

#### WASHOE COUNTY

Integrity Communication Service www.washoecounty.us

#### STAFF REPORT BOARD MEETING DATE: September 22, 2020

**DATE:** August 26, 2020

**TO:** Board of County Commissioners

**FROM:** Roger D. Pelham, MPA, Senior Planner, Planning and Building,

Community Services Department, 328-3622, rpelham@washoecounty.us

**THROUGH:** Mojra Hauenstein, Arch., Planner, Division Director, Planning &

Building Division, Community Services Department, 328-3619,

mhauenstein@washoecounty.us

**SUBJECT:** Public Hearing: Possible adoption of a resolution adopting Master Plan

Amendment Case Number WMPA20-0006 (Population Element) which amends the Washoe County Master Plan, Population Element, to conform to the adopted 2019 Truckee Meadows Regional Plan (TMRP) by including language recognizing the use of the most current adopted Washoe County Consensus Forecast, and removing specific data from

the previous Washoe County Consensus Forecast.

If approved, authorize the Chair to sign a resolution to this effect.

Final approval is subject to a finding of conformance with the Truckee

Meadows Regional Plan. (All Commission Districts.)

#### **SUMMARY**

If adopted, the Master Plan Amendment would amend the Washoe County Master Plan, Population Element to conform to the adopted 2019 Truckee Meadows Regional Plan (TMRP) by including language recognizing the use of the most current adopted Washoe County Consensus Forecast, and removing specific data from the previous Washoe County Consensus Forecast.

Washoe County Strategic Objective supported by this item: Regional and Community Leadership

#### PREVIOUS ACTION

On August 4, 2020, the Washoe County Planning Commission held a duly-noticed public hearing and adopted a resolution recommending approval of Master Plan Amendment Case Number WMPA20-0006 (Population Element) to the Washoe County Board of Commissioners.

On October 10, 2019, the Truckee Meadows Regional Planning Governing Board adopted the 2019 Truckee Meadows Regional Plan. That plan includes Goal PG3, following:

A	<b>GENDA</b>	ITEM#	

#### PG 3 - Use of the Consensus Forecast for Planning

All local government and affected entity master plans, facilities plans, and other similar plans shall utilize the adopted Consensus Forecast and the associated spatial disaggregation as the primary source for determining future regional population and employment demand for the formulation of goals, policies, and facilities and service plans.

The Regional Plan recognizes that some affected entities, due to service area size or targeted services, need to utilize additional or supplementary population data. If these affected entities utilize additional or supplementary population data, the source and methodology must be clearly described in master plans, facilities plans, and other similar plans. These plans must clearly relate back to the adopted Consensus Forecast.

#### **DRAFT LANGUAGE**

The following is the substantive language proposed to be included in the updated Population Element.

#### 2008 - 2030 Consensus Forecast

The most current Consensus for Washoe County, at the time of this writing is the 2008–2018 Consensus Forecast for Washoe County which uses a number of leading forecasts, which has several advantages over using a single source for forecasting population. The consensus approach minimizes the risk of large forecast errors and consensus forecasts consistently outperform individual forecasts across a range of variables. Washoe County recognizes the use of the most current adopted version of the Washoe County Consensus Forecast for all master planning and regional planning activities.

The most current Consensus for Washoe County is available at tmrpa.org, and is incorporated herein, by reference.

Five reputable sources of long-term forecasts for Washoe County were used: Global Insight, a national forecasting firm in Massachusetts that prepares national, state and county forecasts; NPA Data Services, Inc., a national forecasting firm in Arlington, VA that forecasts for every county in the United States, as well as state and national forecasts; Truckee Meadows Water Authority's Population and Employment Econometric Model; Woods and Poole, a national forecasting firm in Washington, DC that forecasts for every county in the United States, as well as state and national forecasts; and the 2006 State Demographer's Forecast.

#### BACKGROUND

After the adoption of the 2019 Truckee Meadows Regional Plan, TMRPA worked with County staff to identify a series of amendments to Washoe County's master plan that are necessary to bring the Washoe County plan into conformance. Staff at TMRPA recognized that Washoe County is in the beginning stages of a comprehensive update to its entire Master Plan. Therefore, they are willing to establish two categories of necessary amendments related to conformance. The first category is for long term amendments that will be taken into consideration during the comprehensive update. The second category is for short term updates that TMRPA feels are necessary to accomplish now, rather than to wait for the update to unfold. This amendment falls into that second category. The plan "focuses on the coordination of master planning in Washoe County as it relates to population, regional form and land use pattern, public facilities and service provision, natural resources, and intergovernmental coordination."

TMRPA staff found specific TMRP policies that were not included in the Washoe County Master Plan. Washoe County seeks to undertake a comprehensive master plan update in the coming year, however TMRPA requested that certain policies be updated in the short term. The proposed amendment addresses the requirements of the Population Element noted in that correspondence (see Planning Commission Staff Report Exhibit B). Necessary changes, as identified by regional staff, are to "Include language recognizing the use of the most current adopted Washoe County Consensus Forecast". In the currently-adopted Population Element, the specific numbers and statistics from the consensus forecast are included, and constitute many pages of text and tables. This also created a situation in which the Population Element was out-of-date each time that a new Consensus Forecast was completed, typically every 2 years.

For this reason simply eliminating the specific numbers within the Population Element and referring to the most recently-adopted Consensus Forecast will allow the Population Element to remain up-to-date without constant amendment and will also simplify the Population Element itself. The amendment consists of, deleting pages 4 through 12 of the Population Element, with the inclusion of the statement, "Washoe County recognizes the use of the most current adopted version of the Washoe County Consensus Forecast for all master planning and regional planning activities". This new language is included under the heading of "Consensus Forecast" in the proposed Population element (see Planning Commission Staff Report Exhibit A).

#### **FISCAL IMPACT**

No fiscal impact.

#### **RECOMMENDATION**

It is recommended that the Board of County Commissioners conduct a public hearing and adopt a resolution adopting Master Plan Amendment Case Number WMPA20-0006 (Population Element) which amends the Washoe County Master Plan, Population Element to conform to the adopted 2019 Truckee Meadows Regional Plan (TMRP) by including language recognizing the use of the most current adopted Washoe County Consensus Forecast, and removing specific data from the previous Washoe County Consensus Forecast.

If approved, authorize the Chair to sign a resolution to this effect.

Final approval is subject to a finding of conformance with the Truckee Meadows Regional Plan.

#### **POSSIBLE MOTION**

Should the Board agree with staff's recommendation, a possible motion would be:

"Move that the Board of County Commissioners conduct a public hearing and adopt a resolution adopting Master Plan Amendment Case Number WMPA20-0006 (Population Element) which amends the Washoe County Master Plan, Population Element to conform to the adopted 2019 Truckee Meadows Regional Plan (TMRP) by including language recognizing the use of the most current adopted Washoe County Consensus Forecast, and removing specific data from the previous Washoe County Consensus Forecast.

And, if approved, authorize the Chair to sign a resolution to this effect.

And, if approved, to direct staff to forward the master plan amendment to the Truckee Meadows Regional Planning Agency for a finding of conformance with the Truckee Meadows Regional Plan."

#### Attachments:

A: Resolution Adopting Master Plan Amendment Case Number WMPA20-0006 (Population Element)

B: PC resolution of 8/4/2020

C: PC staff report of 8/4/2020



#### WASHOE COUNTY COMMISSION

1001 E. 9th Street Reno, Nevada 89512 (775) 328-2000

### RESOLUTION ADOPTING AN AMENDMENT TO THE WASHOE COUNTY MASTER PLAN, POPULATION ELEMENT (WMPA20-0006)

WHEREAS, on August 4, 2020, the Washoe County Planning Commission initiated and recommended approval of an amendment to the master plan to conform to the adopted 2019 Truckee Meadows Regional Plan (TMRP) by including language recognizing the use of the most current adopted Washoe County Consensus Forecast, and removing specific data from the previous Washoe County Consensus Forecast;

WHEREAS, on September 22, 2020, the Washoe County Board of Commissioners held a public hearing on Master Plan Amendment Case Number WMPA20-0006 (Population Element) which amends the Washoe County Master Plan, Population Element, to conform to the adopted 2019 Truckee Meadows Regional Plan (TMRP) by including language recognizing the use of the most current adopted Washoe County Consensus Forecast, and removing specific data from the previous Washoe County Consensus Forecast;

WHEREAS, upon completion of the public hearing on September 22, 2020, this Board voted to adopt the proposed amendment, having made the following findings made by this Board in accordance with Washoe County Code Section 110.820.15:

- 1. <u>Consistency with Master Plan</u>. The proposed amendment is in substantial compliance with the policies and action programs of the Master Plan.
- 2. <u>Compatible Land Uses</u>. The proposed amendment will provide for land uses compatible with (existing or planned) adjacent land uses, and will not adversely impact the public health, safety or welfare.
- 3. Response to Change Conditions. The proposed amendment responds to changed conditions or further studies that have occurred since the plan was adopted by the Board of County Commissioners, and the requested amendment represents a more desirable utilization of land.
- 4. <u>Availability of Facilities</u>. There are or are planned to be adequate transportation, recreation, utility, and other facilities to accommodate the uses and densities permitted by the proposed Master Plan designation.
- 5. <u>Desired Pattern of Growth</u>. The proposed amendment will promote the desired pattern for the orderly physical growth of the County and guides development of the County based on the projected population growth with the least amount of natural resource impairment and the efficient expenditure of funds for public services.
- 6. <u>Effect on a Military Installation</u>. The proposed amendment will not affect the location, purpose and mission of a military installation.

WHEREAS, Under NRS 278.0282, before this adoption can become effective, this Board must submit this proposed amendment to the Truckee Meadows Regional Planning Commission

Master Plan Amendment WMPA20-0006 Population Element Page 2 of 2

and receive a final determination that the proposed amendment conforms with the Truckee Meadows Regional Plan;

#### NOW THEREFORE BE IT RESOLVED,

That this Board of County Commissioners does hereby ADOPT the amendment to the Population Element of the Washoe County Master Plan (Case No. WMPA20-0006), as set forth in Exhibit A-1 attached hereto, to become effective if and when the County has received a final determination that the amendment conforms to the Truckee Meadows Regional Plan.

ADOPTED this 22nd day of September 2020, to be effective only as stated above.

	WASHOE COUNTY COMMISSION
	Dah Lucau Chair
ATTEST:	Bob Lucey, Chair
Nancy Parent, County Clerk	<del></del>

Exhibit A-1



## Department of Community Development

# Comprehensive Plan Population Element



Post Office Box 11130, Reno, NV 89520-0027 – 1001 E. Ninth St., Reno, NV 89512 Telephone: 775.328.6100 – Fax: 775.328.6133 – www.washoecounty.us/comdev/



## Department of Community Development

# Comprehensive Plan Population Element

This document is one of a series that, as adopted, constitutes a part of the Master Plan for Washoe County, Nevada. This document is available for \$10.00 from the Washoe County Department of Community Development. If you have a copy of the Washoe County Comprehensive Plan notebook, please place this behind the Population Element tab. The Washoe County Comprehensive Plan can also be found on our department's website.

In accordance with Article 820 of the Washoe County Development Code, the Population Element (CP06-018) was adopted by Resolution No. 08-19 of the Washoe County Planning Commission on October 7, 2008, by the Washoe County Commission on November 10, 2008 and found in conformance with the Truckee Meadows Regional Plan by the Regional Planning Commission on January 14, 2009. Copies of the adopting resolutions are kept in the Washoe County Planning Commission and Washoe County Commission archival files.

R20-051

This page intentionally left blank.

#### Contents

	Page
Acknowledgments	. <b>v</b>
Introduction	. 1
Population Forecasting Background	. 1
2008 to 2030 Consensus Forecast	. 1
Population	4
Employment	8
Income	. 10
Jurisdictional Splits	. 12
Natural Resources	. 15
Land Resources	. 15
Air Quality	. 15
Water Supply and Quality	. 16
Goals and Policies	. 16
Goal One	. 16
Goal Two	. 16
Policies	. 16
Goal Three	. 16
Policies	. 16
Goal Four	. 16
Policies	. 16
Conclusion	. 17
List of Figures	
2030 Jurisdictional Forecast Unincorporated Washoe County	. 14
List of Tables	
1. Washoe County Consensus Forecast Summary	2
2. Nevada State Demographer's 2006 Forecast	. 3
3. Population by Forecast Source	
4. Washoe County Population 2008-2030	
<ol> <li>Population and Percent Composition of Total Population by Generalized Age Groups</li> </ol>	6
6. Consensus Population Forecast by 5-year Age Cohort 2008-2030	
7. Employment and Percent Composition of Total Establishment Based Employment by Industry Group	
8. Washoe County Establishment Based Employment 2008-2030	9

	Page
9. Washoe County Total Personal Income 2008-2030	10
10. Washoe County Per Capita Personal Income 2008-2030	11
11. 2007 Governor's Certified Population Estimates	12
12. 2007 Jurisdictional Percent of Total Population	12
13. Growth Increment Allocation	13
14. 2030 Jurisdictional Distribution of Population (of remaining growth increment)	<del>13</del>
15 Year 2030 Total Jurisdiction Forecasts	14

#### **Acknowledgments**

#### **Washoe County Board of County Commissioners**

Robert M. Larkin, Chair Bonnie Weber, Vice Chair Jim Galloway David E. Humke Kitty Jung

#### Office of the County Manager

Katy Simon, County Manager John Berkich, Assistant County Manager David Childs, Assistant County Manager

#### **Washoe County Planning Commission**

Christy Magers, Chair Dian VanderWell, Vice Chair Neal Cobb Roger Edwards Roy Hibdon Keith Lockard William Weber

#### **Washoe County Department of Community Development**

Adrian P. Freund, FAICP, Community Development Director

#### **Project Staff**

Donald J. Morehouse, Planner Sara DeLozier, Office Support Specialist Advanced Planning Staff

R20-051

This page intentionally left blank.

#### Introduction

Nevada Revised Statutes, Section 278.170, requires that counties with populations in excess of 100,000 persons prepare a population element as part of their Comprehensive Plan. The purpose of the Population Element is to provide a method for entities to identify the projected growth in population and to set forth plans, policies and action programs through which the needs of the projected population will be met. The Washoe County Comprehensive Plan Population Element examines the population in terms of past and projected growth, generalized age groups, employment, income and land uses supported by the adopted land use plan through the year 2030.2038.

The impacts associated with projected growth patterns are related to the various subject areas of the Comprehensive Plan. In addition to the Population Element, the Conservation Element addresses issues related to aspects of archaeological and historic significance; scenic resources, land resources such as soils and topography; and water issues such as the availability and use of surface water and groundwater, the treatment of wastewater and urban storm water, flood control, floodplains, wetlands and fisheries; and air quality issues as they relate to strategies for dealing with the increased stationary and mobile emissions which are attributed to new growth. The Land Use and Transportation Element (LUTE) addresses issues related to adequately providing for the land use and transportation systems that will be needed for the projected housing and land use demands, while concurrently discouraging sprawled communities where the automobile is viewed as a necessity to obtain daily amenities. The Public Services and Facilities Element addresses issues relating to the provision of necessary services and infrastructure to support the existing and future population base of unincorporated Washoe County.

#### **Population Forecasting Background**

The Truckee Meadows Regional Planning Agency (TMRPA) Regional Plan (Regional Plan) sets forth requirements that each of the jurisdictions utilize Consensus Forecasting as the primary technique in developing a population forecast. Washoe County <u>and its regional partners</u> most recently developed the <u>2008—2018</u> Consensus Forecast with a <u>2018-2038</u> <u>2008—2030</u> forecasted time frame that took into account the variables of population growth rates, age distribution, employment, and income. The previous Consensus Forecast (<u>20032016-20252036</u>) was developed in <u>20032016</u>.

#### 2008 - 2030 Consensus Forecast

The most current Consensus for Washoe County, at the time of this writing is the 2008–2018 Consensus Forecast for Washoe County which uses a number of leading forecasts, which has several advantages over using a single source for forecasting population. The consensus approach minimizes the risk of large forecast errors and consensus forecasts consistently outperform individual forecasts across a range of variables. Washoe County recognizes the use of the most current adopted version of the Washoe County Consensus Forecast for all master planning and regional planning activities.

The most current Consensus for Washoe County is available at tmrpa.org, and is incorporated herein, by reference.

Five reputable sources of long-term forecasts for Washoe County were used: Global Insight, a national forecasting firm in Massachusetts that prepares national, state and county forecasts; NPA Data Services, Inc., a national forecasting firm in Arlington, VA that forecasts for every county in the United States, as well as state and national forecasts; Truckee Meadows Water Authority's Population and Employment Econometric Model; Woods and Poole, a national forecasting firm in Washington, DC that forecasts for every county in the United States, as well as state and national forecasts; and the 2006 State Demographer's Forecast.

The 2008 Consensus Forecast uses these sources and outlines the projected population, employment and income for Washoe County through the year 2030. The forecasts in this document are for all of Washoe County (Reno MSA) including both the cities of Reno and Sparks and the unincorporated areas of Washoe County, including Incline Village. A summary of the consensus forecast for Washoe County is shown in Table 1.

Table One: Washoe County Consensus Forecast Summary

Table 1
Washoe County Consensus Forecast Summary

Year	Total Population	Total Establishment Based Employment	Total Personal Income \$ ('000)	Per Capita Income
<del>2008</del>	<del>419,037</del>	<del>-291,360</del>	<del>\$17,803,397</del>	<del>\$43,041</del>
<del>2010</del>	<del>437,439</del>	<del>-304,640</del>	<del>\$19,322,433</del>	<del>\$44,832</del>
<del>2015</del>	<del>483,803</del>	<del>-338,685</del>	<del>\$23,673,633</del>	<del>\$49,823</del>
<del>2020</del>	<del>528,654</del>	<del>-373,960</del>	<del>\$28,733,037</del>	<del>\$55,217</del>
<del>2025</del>	<del>573,332</del>	<del>-410,670</del>	<del>\$34,688,380</del>	<del>-\$61,058</del>
<del>2030</del>	<del>620,323</del>	<del>-449,883</del>	<del>\$42,010,473</del>	<del>\$67,975</del>

The forecasts prepared by Global Insight, NPA Data Services, Inc., Truckee Meadows Water Authority, Woods and Poole, and the 2006 State Demographer's Forecast were compared for consistency and then averaged to arrive at a consensus number. When comparable numbers were not available from each of the five sources, only the numbers that were comparable were averaged. When less than five sources were used, it is noted in the text.

Table 2: Nevada State Demographer's 2006 Forecast

#### The 2006 Nevada State Demographer's

#### Forecast of Washoe County Population (2006 -2030\*)

<del>Year</del>	<b>Population</b>
<del>2006</del>	<del>406,223</del>
<del>2007</del>	<del>415,775</del>
<del>2008</del>	4 <del>25,554</del>
<del>2009</del>	4 <del>35,535</del>
<del>2010</del>	445,660
<del>2011</del>	4 <del>55,878</del>
<del>2012</del>	<del>466,152</del>
<del>2013</del>	<del>476,300</del>
<del>201</del> 4	<del>486,292</del>
<del>2015</del>	496,074
<del>2016</del>	<del>505,614</del>
<del>2017</del>	<del>514,856</del>
<del>2018</del>	<del>523,837</del>
<del>2019</del>	<del>532,567</del>
<del>2020</del>	<del>541,002</del>
<del>2021</del>	<del>549,150</del>
<del>2022</del>	<del>557,050</del>
<del>2023</del>	<del>564,695</del>
<del>202</del> 4	<del>572,112</del>
<del>2025</del>	<del>579,299</del>
<del>2026</del>	<del>586,248</del>
* <del>2027</del>	<del>595,249</del>
* <del>2028</del>	<del>604,250</del>
* <del>2029</del>	<del>613,251</del>
* <del>2030</del>	<del>622,252</del>

Source: Washoe County and Nevada State Demographer.

\*Note - The latest version (2007) of the Nevada State Demographer's Forecast is not available at time of printing the 2008 Consensus Forecast. The number of new persons added for each year from 2006 to 2026 was averaged (9,001) and applied to this existing forecast in order to extend the population figures to 2030.

Cooperatively, Washoe County and the Nevada State Demographer prepare annual population estimates for July 1 of each year.

#### **Population**

According to the 2008 Consensus Forecast, total population in Washoe County is projected to grow from 419,037 in 2008 to 620,323 in 2030. This represents an average annual growth rate of 1.48 percent. The highest forecasted population for 2030 was 665,150 from NPA Data Services, Inc., and the lowest forecasted population was 539,220 from Woods and Poole. The 2008 and 2030 forecasted population by each source is shown in Table 3.

#### **Table Three: Population by Forecast Source**

Table 3
Population by Forecast Source

Forecast Source	2008 Population	2030 Population
Global Insight	414,900	649,710
NPA Data Services, Inc.	417,440	<del>665,150</del>
Truckee Meadows Water Authority (TMWA)	<del>428,780</del>	<del>625,285</del>
Woods and Poole	<del>408,510</del>	<del>539,220</del>
2006 State Demographer's Forecast	<del>425,554</del>	<del>622,252</del>
Consensus Forecast (Five Sources)	<del>419,037</del>	<del>-620,323</del>

Source: Washoe County, Global Insight, NPA, Woods and Poole, TMWA, and 2006 State Demographer's Forecast.

Most recent vital statistics from the Center for Health Data and Research Nevada State Health Division data show that the natural increase in population (i.e., births minus deaths) results in a "natural" growth rate of 0.71 percent per year. When compared to the forecast for total population, which is projected to grow at an average annual rate of 1.48 percent, the remaining component of the growth rate that results from other factors (net in-migration) is 0.77 percent.

The consensus population forecast for each year is shown in Table 4.

**Table Four: Washoe County Population 2008-2030** 

Table 4
Washoe County Population 2008 – 2030

<del>Year</del>	<b>Population</b>
<del>2008</del>	4 <del>19,037</del>
<del>2009</del>	4 <del>28,195</del>
<del>2010</del>	437,439
<del>2011</del>	<del>446,883</del>
<del>2012</del>	<del>456,215</del>
<del>2013</del>	<del>465,550</del>
<del>2014</del>	<del>474,670</del>
<del>2015</del>	4 <del>83,803</del>
<del>2016</del>	<del>492,789</del>
<del>2017</del>	<del>501,795</del>
<del>2018</del>	<del>510,722</del>
<del>2019</del>	<del>519,742</del>
<del>2020</del>	<del>528,65</del> 4
<del>2021</del>	<del>537,639</del>
<del>2022</del>	<del>546,515</del>
<del>2023</del>	<del>555,480</del>
<del>202</del> 4	<del>564,348</del>
<del>2025</del>	<del>573,332</del>
<del>2026</del>	<del>582,242</del>
<del>2027</del>	<del>591,692</del>
<del>2028</del>	<del>601,181</del>
<del>2029</del>	<del>610,725</del>
<del>2030</del>	<del>620,323</del>

Source: Washoe County, NPA, Global Insight, Woods and Poole, TMWA, and 2006 State Demographer's Forecast.

According to the 2008 Consensus Forecast, the age distribution of the population is expected to shift over the next two decades. Changes of note include the continued aging of the baby becomer population, a decrease in the working group (ages 20-64) and a marked increase in the retired group (ages 65 and older). Population by cohort data is available from Global Insight, NPA Data Services, Inc. and Woods and Poole, however, this data is not available from TMWA or the 2006 State Demographer's Forecast. Population by 5-year Age Cohort for 2008 - 2030 is shown in Table 6 on page 7.

**POPULATION ELEMENT** 

#### Table Five: Population and Percent Composition of Total Population by Generalized Age Groups

Table 5
Population and Percent Composition of Total Population by Generalized Age Groups

Generalized Age Group		<del>2008</del>	<del>2030</del>			
Generalized Age Group	Population	Percent of Total	<b>Population</b>	Percent of Total		
Preschool (Ages 0-4)	<del>29,243</del>	<del>7%</del>	43,483	<del>7%</del>		
School (Ages 5-19)	83,911	<del>20%</del>	<del>123,483</del>	<del>20%</del>		
Working (Ages 20-64)	<del>251,731</del>	<del>61%</del>	<del>344,293</del>	<del>56%</del>		
Retired (Ages 65 and older)	48,753	<del>12%</del>	<del>106,767</del>	<del>17%</del>		
Totals*	413,638	<del>100%</del>	<del>618,026</del>	<del>100%</del>		

Source: Washoe County, Global Insight, NPA and Woods and Poole.

Note: \*Population by cohort is not available from Truckee Meadows Water Authority or 2006 State

Demographer's Forecast

Table Six: Consensus Population Forecast by 5-year Age Cohort 2008-2030

Table 6
Consensus Population Forecast by 5-year Age Cohort 2008 – 2030

					<u> </u>	real Age			2000	1	
Age	<del>2008</del>	<del>2009</del>	<del>2010</del>	<del>2011</del>	<del>2012</del>	<del>2013</del>	<del>2014</del>	<del>2015</del>	<del>2016</del>	<del>2017</del>	<del>2018</del>
0-4	<del>29,243</del>	<del>29,940</del>	<del>30,493</del>	<del>31,130</del>	31,783	<del>32,440</del>	33,087	33,743	34,380	35,020	<del>35,637</del>
5-9	<del>27,427</del>	<del>27,950</del>	<del>28,637</del>	<del>29,257</del>	<del>29,893</del>	30,543	<del>31,247</del>	<del>31,817</del>	<del>32,453</del>	33,133	<del>33,807</del>
10-14	<del>27,437</del>	<del>27,760</del>	<del>28,070</del>	<del>28,390</del>	<del>28,787</del>	<del>29,277</del>	<del>29,890</del>	30,397	<del>32,257</del>	<del>31,643</del>	32,300
<del>15-1</del> 9	<del>29,047</del>	<del>29,453</del>	<del>29,780</del>	30,213	<del>30,570</del>	<del>30,887</del>	<del>31,280</del>	<del>31,643</del>	<del>31,973</del>	<del>32,643</del>	<del>32,913</del>
<del>20-2</del> 4	<del>29,347</del>	<del>30,203</del>	<del>31,107</del>	31,923	<del>32,690</del>	33,337	33,777	<del>34,160</del>	<del>34,640</del>	<del>35,057</del>	<del>35,390</del>
<del>25-2</del> 9	<del>28,673</del>	<del>29,310</del>	30,080	<del>30,620</del>	<del>31,237</del>	<del>31,810</del>	<del>32,500</del>	33,280	33,967	<del>34,653</del>	<del>35,200</del>
<del>30-3</del> 4	<del>27,580</del>	<del>28,097</del>	<del>28,430</del>	<del>29,050</del>	<del>29,550</del>	<del>30,157</del>	30,780	<del>31,537</del>	<del>32,033</del>	<del>32,637</del>	33,203
<del>35-3</del> 9	<del>29,060</del>	<del>29,193</del>	<del>29,443</del>	<del>29,760</del>	<del>30,170</del>	30,753	<del>31,227</del>	<del>31,537</del>	<del>32,673</del>	<del>32,673</del>	33,307
40-44	<del>28,977</del>	<del>29,040</del>	<del>29,323</del>	<del>29,637</del>	<del>29,930</del>	<del>30,113</del>	<del>30,227</del>	<del>30,467</del>	<del>30,750</del>	<del>31,140</del>	<del>31,683</del>
<del>45-4</del> 9	<del>31,087</del>	<del>31,340</del>	<del>31,367</del>	<del>31,367</del>	<del>31,423</del>	<del>31,503</del>	<del>31,760</del>	<del>32,240</del>	<del>32,733</del>	33,223	<del>33,607</del>
<del>50-5</del> 4	<del>29,837</del>	<del>30,267</del>	<del>30,773</del>	<del>31,170</del>	<del>31,507</del>	31,793	<del>32,093</del>	<del>32,193</del>	<del>32,250</del>	32,380	<del>32,530</del>
<del>55-5</del> 9	<del>25,993</del>	<del>26,623</del>	<del>27,150</del>	<del>27,680</del>	<del>28,193</del>	<del>28,640</del>	<del>28,913</del>	<del>29,273</del>	<del>29,557</del>	<del>29,793</del>	<del>29,990</del>
<del>60-6</del> 4	<del>21,177</del>	<del>22,110</del>	<del>23,047</del>	<del>23,813</del>	<del>24,323</del>	<del>24,830</del>	<del>25,453</del>	<del>25,967</del>	<del>26,463</del>	<del>26,953</del>	<del>27,387</del>
<del>65-6</del> 9	<del>16,137</del>	<del>16,973</del>	<del>17,790</del>	<del>18,643</del>	<del>19,570</del>	<del>20,447</del>	<del>21,203</del>	<del>22,013</del>	<del>22,670</del>	<del>23,087</del>	<del>23,520</del>
<del>70-7</del> 4	11,883	<del>12,370</del>	<del>12,890</del>	<del>13,440</del>	<del>14,087</del>	14,733	<del>15,047</del>	<del>16,020</del>	<del>16,693</del>	<del>17,363</del>	<del>18,167</del>
<del>75+</del>	<del>20,733</del>	<del>21,627</del>	<del>22,613</del>	<del>23,673</del>	<del>24,817</del>	<del>26,040</del>	<del>27,337</del>	<del>28,863</del>	30,100	31,680	33,290
<del>Total</del>	<del>413,638</del>	<del>422,256</del>	<del>430,993</del>	<del>439,766</del>	<del>448,530</del>	<del>457,303</del>	<del>465,821</del>	<del>475,150</del>	<del>485,592</del>	<del>493,078</del>	<del>501,931</del>

Table Six: Consensus Population Forecast by 5-year Age Cohort 2008-2030 (continued)

Age   2019   2020   2021   2022   2023   2024   2025   2026   2027   2028   2029   2030	Age	<del>2019</del>	<del>2020</del>	<del>2021</del>	2022	2023	<del>202</del> 4	<del>2025</del>	<del>2026</del>	2027	<del>2028</del>	2029	2030
---	-----	-----------------	-----------------	-----------------	------	------	------------------	-----------------	-----------------	------	-----------------	------	------

#### Washoe County Comprehensive Plan

	00.000	00.000	07.557	00.400	00.007	00.400	40.457	40.000	44 400	40.400	40.047	40.400
0-4	<del>36,290</del>	36,923	<del>37,557</del>	<del>38,190</del>	38,837	39,483	40,157	40,820	41,490	42,133	<del>42,817</del>	43,483
<del>5-9</del>	<del>34,487</del>	<del>35,157</del>	35,833	<del>36,487</del>	<del>37,140</del>	<del>37,770</del>	38,420	<del>39,053</del>	<del>39,710</del>	40,330	40,950	41,583
<del>10-14</del>	33,033	<del>33,613</del>	34,280	34,980	35,700	<del>36,407</del>	<del>37,120</del>	<del>37,820</del>	38,513	<del>39,157</del>	39,793	40,423
<del>15-19</del>	33,410	<del>34,127</del>	34,813	<del>35,523</del>	<del>36,263</del>	<del>37,077</del>	<del>37,727</del>	38,463	39,240	39,990	40,737	41,477
<del>20-24</del>	<del>35,850</del>	<del>36,227</del>	<del>36,593</del>	<del>37,030</del>	<del>37,610</del>	<del>38,140</del>	<del>38,967</del>	<del>39,753</del>	40,580	41,393	42,287	42,970
<del>25-29</del>	35,540	<del>35,777</del>	<del>36,130</del>	<del>36,397</del>	<del>36,580</del>	<del>36,877</del>	<del>37,083</del>	<del>37,277</del>	<del>37,500</del>	38,007	<del>38,467</del>	<del>39,260</del>
<del>30-34</del>	<del>33,927</del>	34,710	<del>35,430</del>	<del>36,127</del>	<del>36,683</del>	36,993	<del>37,230</del>	<del>37,557</del>	<del>37,793</del>	38,073	38,470	38,750
<del>35-39</del>	33,973	<del>34,767</del>	35,320	<del>35,973</del>	<del>36,627</del>	<del>37,430</del>	<del>38,327</del>	<del>39,137</del>	39,923	40,673	41,167	41,603
<del>40-44</del>	<del>32,127</del>	<del>32,377</del>	<del>32,957</del>	<del>33,423</del>	34,027	34,643	<del>35,407</del>	<del>35,917</del>	36,530	<del>37,250</del>	38,123	39,090
<del>45-49</del>	<del>33,957</del>	34,413	34,950	<del>35,570</del>	<del>36,357</del>	<del>37,037</del>	<del>37,550</del>	38,380	<del>39,150</del>	<del>39,877</del>	40,637	41,530
<del>50-54</del>	<del>32,860</del>	33,377	33,923	<del>34,443</del>	34,880	<del>35,257</del>	<del>35,770</del>	36,330	<del>37,007</del>	<del>37,650</del>	<del>38,187</del>	<del>38,537</del>
<del>55-59</del>	30,230	30,253	<del>30,263</del>	<del>30,317</del>	30,403	<del>30,643</del>	<del>31,063</del>	<del>31,490</del>	31,903	<del>32,173</del>	32,393	32,723
<del>60-64</del>	<del>27,657</del>	<del>27,993</del>	<del>28,287</del>	<del>28,527</del>	<del>28,737</del>	<del>28,980</del>	<del>29,033</del>	<del>29,067</del>	<del>29,153</del>	<del>29,227</del>	<del>29,447</del>	<del>29,830</del>
<del>65-69</del>	<del>24,083</del>	<del>24,527</del>	<del>24,960</del>	<del>25,397</del>	<del>25,787</del>	<del>26,017</del>	<del>26,317</del>	<del>26,563</del>	<del>26,763</del>	<del>26,937</del>	<del>27,167</del>	<del>27,187</del>
<del>70-74</del>	<del>18,803</del>	<del>19,460</del>	<del>20,013</del>	<del>20,340</del>	20,720	<del>21,187</del>	<del>21,583</del>	<del>21,940</del>	<del>22,327</del>	<del>22,667</del>	<del>22,863</del>	<del>23,137</del>
<del>75+</del>	34,947	<del>36,667</del>	38,447	40,400	42,393	44,353	46,370	48,343	<del>50,270</del>	<del>52,313</del>	<del>54,397</del>	<del>56,443</del>
<del>Total</del>	<del>511,174</del>	<del>520,368</del>	<del>529,756</del>	<del>539,12</del> 4	<del>548,744</del>	<del>558,29</del> 4	<del>568,12</del> 4	<del>577,910</del>	<del>587,852</del>	<del>597,850</del>	<del>607,902</del>	<del>618,026</del>

Source: Washoe County, NPA, Global Insight and Woods and Poole.

Note: Population by cohort is not available from Truckee Meadows Water Authority or 2006 State Demographer's Forecast, therefore the total population number is slightly lower than the Washoe County Consensus Forecast figures.

#### **Employment**

According to the 2008 Consensus Forecast, employment for all of Washoe County is projected to grow from 291,360 in 2008 to 449,883 in 2030. This represents an average annual growth rate of 1.6 percent. The 2008 and 2030 forecasted employment and percent of total employment by industry group is shown below in Table 7. To allow for consistency within employment sectors, only employment data from NPA Data Services and Woods and Poole forecasts was used.

Table Seven: Employment and Percent Composition of Total Establishment Based Employment by Industry Group

Table 7
Employment and Percent Composition of Total
Establishment Based Employment by Industry Group

Employment by Industry	2008		<del>2030</del>	
Group	Jobs	Percent of Total	Jobs	Percent of Total
Natural Resources	<del>2,833</del>	<del>1%</del>	<del>5,007</del>	<del>1%</del>
Construction	<del>26,458</del>	9%	<del>38,558</del>	9%
<u>Manufacturing</u>	<del>16,656</del>	<del>6%</del>	<del>26,553</del>	<del>6%</del>
Transportation, Communication and Public Utilities	<del>15,748</del>	<del>5%</del>	23,204	<del>5%</del>
	14,377	<del>5%</del>	<del>25,568</del>	<del>6%</del>
Retail Trade	37,904	<del>13%</del>	60,567	<del>13%</del>
Finance, Insurance, & Real Estate	30,993	<del>11%</del>	49,586	<del>11%</del>
Services	<del>116,930</del>	40%	<del>179,688</del>	40%
Government	<del>29,391</del>	<del>10%</del>	41,055	9%
Totals	<del>291,360</del>	<del>100%</del>	449,883	<del>100%</del>

Source: Washoe County, NPA and Woods and Poole.

Note: The employment data include wage and salary workers, proprietors, private household employees, and miscellaneous workers of full and part-time jobs. Because part-time workers are included, a person holding two part-time jobs would be counted twice. Jobs are counted by place of work and not place of residence of the worker. Therefore, a job in the Reno Metropolitan Area is counted in Washoe County, regardless of where the worker resides. Due to rounding, the "Percent of Total" may not add up to 100%.

Industry sectors remain remarkably stable from 2008 to 2030. An increase is seen in Wholesale Trade, up from 5% to 6%, while the Government sector suffers a slight decline, from 10% to 9%. The industries that represent the largest percentage of total employment in 2030 are Services, Finance, Insurance and Real Estate (FIRE) and Retail Trade. The largest numeric increase is in the Services sector, up 62,758 jobs, followed by Retail Trade, with an increase of 22,633 jobs.

The industries that represent the smallest percentage of total employment in 2030 are Natural Resources, Manufacturing, Wholesale Trade and Transportation, Communication and Public Utilities. The smallest numeric increase is seen in the Natural Resources category (comprised of Mining, Agricultural Services, Other and Farm Based employment sectors) with an increase of just 2,174 jobs. Transportation, Communication and Public Utilities has the second smallest numeric increase over time, at 7,456 jobs.

The consensus employment forecast by year is listed in Table 8.

#### Table Eight: Washoe County Establishment Based Employment 2008-2030

Table 8
Washoe County Establishment Based Employment 2008 – 2030

Year	Employment 2008 - 2030 Employment	
<del>2008</del>	<del>291,360</del>	
<del>2009</del>	<del>298,100</del>	
<del>2010</del>	304,640	
<del>2011</del>	311,455	
<del>2012</del>	318,360	
<del>2013</del>	325,030	
<del>2014</del>	331,975	
<del>2015</del>	338,685	
<del>2016</del>	<del>345,695</del>	
<del>2017</del>	<del>352,720</del>	
<del>2018</del>	359,780	
<del>2019</del>	<del>366,860</del>	
<del>2020</del>	<del>373,960</del>	
<del>2021</del>	<del>381,090</del>	
<del>2022</del>	<del>388,580</del>	
<del>2023</del>	<del>395,785</del>	
<del>202</del> 4	403,370	
<del>2025</del>	4 <del>10,670</del>	
<del>2026</del>	418,360	
<del>2027</del>	4 <del>26,120</del>	
<del>2028</del>	<del>433,960</del>	
<del>2029</del>	441,880	
<del>2030</del>	449,883	

Source: Washoe County, NPA and Woods and Poole.

Note: Total establishment based employment is based on NPA Data Services, Inc. and Woods and Poole forecasts. The Truckee Meadows Water Authority forecast does not provide data regarding employment.

Washoe County Comprehensive Plan

According to the 2008 Consensus Forecast, total personal income is expected to grow from \$17,803,397 in 2008 to \$42,010,473 in 2030. This represents the total personal income received by persons from wages and salaries, other labor income, and transfer payments less personal contributions for social insurance as adjusted for place of residence. All personal income data are presented in 2004 dollars. This is used to measure the "real" change in earnings and income when inflation is taken into account. The consensus forecast for total personal income for each year is shown in Table 9.

Table Nine: Washoe County Total Personal Income 2008-2030

Table 9
Washoe County Total Personal Income 2008 –2030

Year Total Personal Income \$ ('0			
<del>2008</del>	<del>17,803,397</del>		
<del>2009</del>	<del>18,550,337</del>		
<del>2010</del>	<del>19,322,433</del>		
<del>2011</del>	<del>20,147,713</del>		
<del>2012</del>	<del>21,002,110</del>		
<del>2013</del>	<del>21,852,070</del>		
<del>2014</del>	<del>22,757,853</del>		
<del>2015</del>	<del>23,673,633</del>		
<del>2016</del>	<del>24,635,127</del>		
<del>2017</del>	<del>25,626,317</del>		
<del>2018</del>	<del>26,646,637</del>		
<del>2019</del>	<del>27,675,017</del>		
<del>2020</del>	<del>28,733,037</del>		
<del>2021</del>	<del>29,840,343</del>		
<del>2022</del>	<del>30,987,837</del>		
<del>2023</del>	<del>32,169,760</del>		
<del>202</del> 4	<del>33,402,743</del>		
<del>2025</del>	<del>34,688,380</del>		
<del>2026</del>	<del>36,023,317</del>		
<del>2027</del>	37,477,263		
<del>2028</del>	38,948,053		
<del>2029</del>	40,472,320		
<del>2030</del>	<del>42,010,473</del>		

Source: Washoe County, NPA, Global Insight and Woods and Poole.

Note: Total personal income is based on Global Insight, NPA Data Services, Inc. and Woods and Poole forecasts. The Truckee Meadows Water Authority forecast or 2006 State Demographer's Forecast does not provide data regarding income.

The consensus forecast for per capita personal income for each year is listed below:

Table Ten: Washoe County Per Capita Personal Income 2008-2030

Table 10
Washoe County Per Capita Personal Income 2008 –2030

<del>Year</del>	Per Capita Personal Income		
<del>2008</del>	43,041		
<del>2009</del>	43,931		
<del>2010</del>	44,832		
<del>2011</del>	<del>45,815</del>		
<del>2012</del>	46,824		
<del>2013</del>	4 <del>7,785</del>		
<del>2014</del>	4 <del>8,855</del>		
<del>2015</del>	49,823		
<del>2016</del>	<del>50,732</del>		
<del>2017</del>	<del>51,972</del>		
<del>2018</del>	<del>53,088</del>		
<del>2019</del>	54,140		
<del>2020</del>	<del>55,217</del>		
<del>2021</del>	<del>56,328</del>		
<del>2022</del>	<del>57,478</del>		
<del>2023</del>	<del>58,624</del>		
<del>202</del> 4	<del>59,830</del>		
<del>2025</del>	61,058		
<del>2026</del>	<del>62,334</del>		
<del>2027</del>	63,753		
<del>2028</del>	<del>65,147</del>		
<del>2029</del>	<del>66,577</del>		
<del>2030</del>	<del>67,975</del>		

Source: Washoe County, Global Insight, NPA and Woods and Poole.

Note: Total per capita personal income is based on Global Insight, NPA Data Services, Inc. and Woods and Poole forecasts. The Truckee Meadows Water Authority forecast and 2006 State Demographer's Forecast does not provide data regarding income.

#### **Jurisdictional Splits**

Reno, Sparks and Washoe County use the Governor's certified population estimates of 2007 as a starting point for determining jurisdictional forecasts for the year 2030.

Table Eleven: 2007 Governor's Certified Population Estimates

Table 11
2007 Governor's Certified Population Estimates

Washoe County Total 2007	<del>418,061</del>			
Reno City Total 2007	<del>220,613</del>			
Sparks City Total 2007	<del>89,449</del>			
Unincorporated Washoe County Total 2007	<del>107,999</del>			

In 2007, each jurisdiction contained the following percent of total population:

Table Twelve: 2007 Jurisdictional Percent of Total Population

Table 12
2007 Jurisdictional Percent of Total Population

Reno Percent of Total	<del>52.77%</del>
Sparks Percent of Total	<del>21.40%</del>
Unincorporated Washoe County Percent of Total	<del>25.83%</del>

An analysis of historic census and estimated population figures since 1980 shows these jurisdictional percentages have remained relatively stable over time, with little apparent impact attributable to previous regional plans (prior to the 2007 Truckee Meadows Regional Plan Update) or conforming jurisdiction master plans.

In the 2008 Consensus Forecast, there was a desire to reflect a potential impact of the 2007 Truckee Meadows Regional Plan on jurisdictional shares of population through the year 2030. The influence of plan policies on growth and development patterns, and the possible impacts on future settlement patterns are the subject of significant debate and reflect a different approach to forecasting in a multi-jurisdictional environment than forecasts based on a mere reflection and continuation of historic trends. While all forecasts reflect inherent uncertainties, especially in regions with highly variable decadal growth rates, forecasts associated with regional plan policies can provide a useful guide, over time, as to the effectiveness and need for amendment of such growth policies.

The year 2030 Washoe County Consensus Forecast of 620,343 persons exceeds the 2007 Governor's certified estimate of 418,061 by a growth increment of 202,262 persons.

Reno, Sparks and Washoe County have decided to allocate the growth increment of 202,262 persons in the following manner:

#### Table Thirteen: Growth Increment Allocation

Table 13
Growth Increment Allocation

25% of Growth Increment (50,566 persons) at Year 2030	Allocate to Centers, TOD Corridors, Emerging Employment Centers in Reno and Sparks
75% of Growth Increment (151,696 persons) at	Allocate based on adjusted jurisdictional shares
<del>Year 2030</del>	of population of 50% City of Reno, 24% City of
	Sparks and 26% Unincorporated Washoe

The approach that allocates 25% of the growth increment to Centers, TOD Corridors and Emerging Employment Centers recognizes that the 2007 Regional Plan policies have increasing impact over time. Thus, the growth increment attributed to these policies increases from 2008 to 2030 in a linear fashion. Interpolation of jurisdictional population forecasts from 2008 to 2030 is the responsibility of each jurisdiction and is addressed in local population master plan elements, if desired. This consensus forecast establishes only the beginning (2007 certified estimates) and end points (allocated 2030 consensus forecast by jurisdiction) of that forecast series for each jurisdiction through the year 2030.

Analysis of the 25% population increment (50,566 persons) allocated to each jurisdiction's Centers, TOD Corridors and Emerging Employment Centers (EEC's) yielded the following assumptions based on corridor, center and emerging employment center land areas and density assumptions:

- 21.3% of the increment will be allocated to the City of Reno (43,082 persons);
- 3.7% of the increment will be allocated to the City of Sparks (7,484 persons).

While the City of Sparks has major emerging employment centers in its jurisdiction, it is recognized that these EEC's have lower densities than centers and corridors and that these EEC's are located in or near to Sparks' traditional growth areas. Sparks' EEC's, however, are extremely important to jobs-housing balance and trip reduction policies.

In the future, Washoe County is expected to designate at least two Secondary Transit Corridors and to designate Infill Opportunity Areas under the policies of the 2007 Regional Plan. Under the forecast approach of the Consensus Forecast, Washoe County may analyze the impact of these designations and include any appropriate and related population shares in its Population Element to be submitted to the Regional Planning Agency. Washoe County may also consider in the future approved but not built development as a component of its Population Element.

Allocation of the remaining (non-centers, corridors and EEC) growth increment (75% or 151,596 persons) to the jurisdictions is based upon a minor modification of the historic jurisdictional distribution of population, as follows:

#### Table Fourteen: 2030 Jurisdictional Distribution of Population (of remaining growth increment)

Table 14

2030 Jurisdictional Distribution of Population (of remaining growth increment)

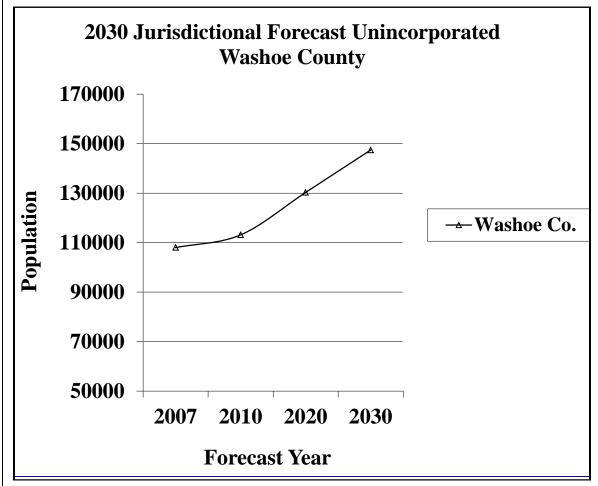
	<u> </u>	
City of Reno Year 2030 Allocation	<del>50%</del>	75,848 persons
City of Sparks Year 2030 Allocation	<del>24%</del>	36,407 persons
Unincorporated Washoe County Year 2030 Allocation	<del>26%</del>	39,441 persons

#### **Table Fifteen: Year 2030 Total Jurisdiction Forecasts**

Table 15
Year 2030 Total Jurisdiction Forecasts

Jurisdiction	2007 Certified	Centers, Corridors	Remaining	2030 Jurisdiction
	Estimates	and EEC Increment	Increment	Forecast
Reno	<del>220,613</del>	<del>43,082</del>	<del>75,848</del>	<del>339,543</del>
<del>Sparks</del>	89,449	<del>7,484</del>	<del>36,407</del>	<del>133,340</del>
Unincorporated	107,999		<del>39,441</del>	<del>147,440</del>
Washoe County				
Total County	<del>418,061</del>	<del>50,566</del>	<del>151,696</del>	<del>620,323</del>

Figure 1: 2030 Jurisdictional Forecast Unincorporated Washoe County



#### **Natural Resources**

#### **Land Resources**

The factors which influence, and will continue to influence, the pattern of land use in the County include historic growth patterns, development trends, availability of infrastructure, public land and development constraints. The Washoe County Comprehensive Plan Land Use and Transportation Element (LUTE) and Area Plans are intended to implement the local and regional goals of improved traffic mobility and air quality, and achieve a balance of employment and housing opportunities. Accommodating future growth requires coordinated planning and decision making designed to best manage limited fiscal and environmental resources. The success of local commerce and industry depends on the availability of public infrastructure including schools, parks, libraries, hospitals and the sewers, water and streets required to serve those facilities. Existing vacant planned land use and approved projects could easily accommodate the projected population. The natural resources of the County will support the projected population on a continuing basis without unreasonable impairment.

#### **Air Quality**

The Washoe County District Health Department, Air Quality Management Division (AQMD) has provided an Air Quality Trends report to present air quality data from 1995 to 2006. Listed below are the Attainment Status figures for this 11-year period:

#### Particulate Matter < microns size (PM10):

24-hour – "Serious Non-Attainment (as of 2/7/01)
Annual – Attainment

The Truckee Meadows Hydrographic Basin (Reno/Sparks urban area) defines the boundaries for the PM10 non-attainment area. On January 14, 2005, Washoe County recorded exceeded the 24 hour National Ambient Air Quality Attainment Standards (NAAQS). This was the first time the 24 hour was exceeded since 1999.

#### Particulate Matter <2.5 microns in size (PM2.5):

24-hour – Attainment

Annual – Attainment

The AQMD began monitoring for PM2.5 in January 1999. The Environmental Protection Agency (EPA) requires three years of complete and quality assured data prior to the classification of the area. In 2005, EPA designated Washoe County attainment of the 24 hour annual PM2.5 NAAQS.

#### Carbon Monoxide:

1-hour - Attainment

8-hour – Moderate (<12.7 ppm) "Moderate" Non-Attainment

The boundaries for the CO non-attainment area are also considered to be the Truckee Meadows Hydrographic Area 87. The last time the 8 hour CO NAAQS was exceeded was recorded on December 13, 1991. In September 2005, Washoe County AQMD submitted a request to the EPA for re-designation to an attainment area for the 8 hour NAAQS. Washoe County, including the Truckee Meadows CO NAA, is in attainment for the 1-hour CO NAAQS.

#### Ozone:

1-hour – NAAQS Rescinded June 2005. Previously "Marginal" Non-Attainment

8-hour – Attainment

Washoe County was designated a marginal ozone non-attainment area until EPA rescinded the 1 hour NAAQS in 2005. EPA has designated Washoe County as attainment of the 8-hour ozone standard.

#### Water Supply and Quality

In accordance with the Nevada Revised Statutes (NRS) chapter 540A, the Regional Water Planning Commission must adopt a plan that covers the supply of municipal and industrial (M&I) water, quality of water, sanitary sewage, drainage of storm waters, and the control of floods. The 2004 – 2025 Washoe County Comprehensive Regional Water Management Plan provides an extensive outlook and measures to sustain the criteria listed above with regard to population growth over the next twenty years. Unfortunately, the Water Management Plan does not include the 2025 to 2030 period.

#### **Goals and Policies**

Goal One: Update the Washoe County Comprehensive Plan Population Element pursuant to a schedule adopted in the most recent version of the adopted Truckee Meadows Regional Plan to ensure that planned population, land use, and public services and facilities are based on the most current information.

Goal Two: Maintain a 20-year planning horizon for the Washoe County Comprehensive Plan.

POP.2.1 The Washoe County Department of Community Development will adjust the planning horizon for the Washoe County Comprehensive Plan every five years, at a minimum. This update will be in conjunction with the five-year update for the Washoe County Comprehensive Plan and Truckee Meadows Regional Plan, to include its elements and area plans.

Goal Three: Plan for a balanced development pattern that includes employment and housing opportunities, public services and open spaces.

POP.3.1 The Washoe County Department of Community Development will include an analysis of the existing land use acreage relative to existing and planned population in staff reports prepared in conjunction with Comprehensive Plan amendments and comprehensive updates to other master plan elements.

Goal Four: Coordinate population growth with the availability of water, sanitary sewer, streets and highways, and other public facilities and services.

POP.4.1 The Washoe County Department of Community Development will include an analysis of the demands for public services and facilities relative to existing and planned population in staff reports prepared in conjunction with Comprehensive Plan amendments.

#### Conclusion

The growth in employment and population in unincorporated Washoe County through the year 2030-2038 will have a broad range of impacts. The issues that must be addressed as a result of these impacts will be complex. These issues, which are discussed in the following elements, provide the basis for the Washoe County Comprehensive Plan.

Conservation planning must address protection of archaeological sites, historic places and scenic areas; the relationship between land development and soils, topography, vegetation, geological hazards, geothermal sites, minerals, wildlife and agricultural areas; and the interrelated issues of surface water, groundwater, wastewater, urban storm water, flood control, protection of floodplains, wetlands and fisheries. Planning and management strategies must be implemented as soon as possible in order to ensure adequate water resources for future growth and development. Air quality planning and implementation measures must be continued to reduce carbon monoxide, ozone and total suspended particulate emissions in the Truckee Meadows.

Public services and facilities planning must recognize that the location of development in new areas, as well as population growth in general, will create the need for new and expanded public services and facilities. Adequate public safety, general government, libraries, schools, parks and recreation, and other public facilities must be provided to ensure efficient delivery of public services and a desirable quality of life.

Washoe County Comprehensive Plan

This page left intentionally blank.

#### Attachment B



#### RESOLUTION OF THE WASHOE COUNTY PLANNING COMMISSION

### ADOPTING AMENDMENTS TO THE WASHOE COUNTY MASTER PLAN, POPULATION ELEMENT (WMPA20-0006), AND RECOMMENDING ITS ADOPTION TO THE BOARD OF COUNTY COMMISSIONERS

#### Resolution Number 20-20

Whereas, Master Plan Amendment Case Number WMPA20-0006 came before the Washoe County Planning Commission for a duly noticed public hearing on August 4, 2020; and

Whereas, the Washoe County Planning Commission heard public comment and input from both staff and the public regarding the proposed master plan amendment; and

Whereas, the Washoe County Planning Commission gave reasoned consideration to the information it received regarding the proposed master plan amendments;

Whereas, the Washoe County Planning Commission has made the following findings necessary to support adoption of the proposed Master Plan Amendment Case Number WMPA20-0006, as set forth in NRS chapter 278 and Washoe County Code Chapter 110 (Development Code), Article 820;

#### Washoe County Code Section 110.820.15 (d) Master Plan Amendment Findings

- 1. <u>Consistency with Master Plan.</u> The proposed amendment is in substantial compliance with the policies and action programs of the Master Plan.
- 2. <u>Compatible Land Uses.</u> The proposed amendment will provide for land uses compatible with (existing or planned) adjacent land uses, and will not adversely impact the public health, safety or welfare.
- 3. Response to Change Conditions. The proposed amendment responds to changed conditions or further studies that have occurred since the plan was adopted by the Board of County Commissioners, and the requested amendment represents a more desirable utilization of land.
- 4. <u>Availability of Facilities.</u> There are or are planned to be adequate transportation, recreation, utility, and other facilities to accommodate the uses and densities permitted by the proposed Master Plan designation.
- 5. <u>Desired Pattern of Growth.</u> The proposed amendment will promote the desired pattern for the orderly physical growth of the County and guides development of the County based on the projected population growth with the least amount of natural resource impairment and the efficient expenditure of funds for public services.
- 6. <u>Effect on a Military Installation.</u> The proposed amendment will not affect the location, purpose and mission of the military installation.

Whereas, the Washoe County Planning Commission approval was by a minimum of 2/3 of the total membership as required by statute:

Now, therefore, be it resolved that pursuant to NRS 278.210(3):

- (1) Subject to approval by the Washoe County Board of County Commissioners and a finding of conformance with the Truckee Meadows Regional Plan, the Washoe County Planning Commission does hereby adopt Master Plan Amendment Case Number WMPA20-0006, comprised of the Population Element as included at Exhibit A to this resolution, descriptive matter and other matter intended to constitute the amendments as submitted at the public hearing noted above; and,
- (2) To the extent allowed by law, this approval is subject to the conditions adopted by the Planning Commission at the public hearing noted above.

A certified copy of this resolution shall be submitted to the Board of County Commissioners and any appropriate reviewing agencies in accordance with NRS 278.220.

ADOPTED on August 4, 2020

WASHOE COUNTY PLANNING COMMISSION

ATTEST:

Trevor Lloyd, Secretally

Lărry Chesney, Chair

Attachment: Exhibit A - Population Element

#### Exhibit A - WMPA20-0006

Strikethrough = to be deleted

<u>Underline</u> = to be added



## Comprehensive Plan Population Element



Post Office Box 11130, Reno, NV 89520-0027 – 1001 E. Ninth St., Reno, NV 89512 Telephone: 775.328.6100 – Fax: 775.328.6133 – www.washoecounty.us/comdev/



# Comprehensive Plan Population Element

This document is one of a series that, as adopted, constitutes a part of the Master Plan for Washoe County, Nevada. This document is available for \$10.00 from the Washoe County Department of Community Development. If you have a copy of the Washoe County Comprehensive Plan notebook, please place this behind the Population Element tab. The Washoe County Comprehensive Plan can also be found on our department's website.

in accordance with Article 820 of the Washoe County Development Code, the Population Element (CP06-018) was adopted by Resolution No. 08-19 of the Washoe County Planning Commission on October 7, 2008, by the Washoe County Commission on November 10, 2008 and found in conformance with the Truckee Meadows Regional Plan by the Regional Planning Commission on January 14, 2009. Copies of the adopting resolutions are kept in the Washoe County Planning Commission and Washoe County Commission archival files.

#### Washoe County Comprehensive Plan

POPULATION ELEMENT

This page intentionally left blank.

#### Contents

	Page
Acknowledgments	V
Introduction	1
Population Forecasting Background	1
2008 to 2030 Consensus Forecast	1
Population	4
Employment	8
Income	10
Jurisdictional Splits	12
Natural Resources	15
Land Resources	15
Air Quality	15
Water Supply and Quality	16
Goals and Policies	16
Goal One	16
Goal Two	16
Policies	16
Goal Three	16
Policies	16
Goal Four	16
Policies	16
Conclusion	17
List of Figures	
2030 Jurisdictional Forecast Unincorporated Washoe County	14
List of Tables	
1. Washoe County Consensus Forecast Summary	2
2. Nevada State Demographer's 2006 Forecast	3
3. Population by Forecast Source	4
4. Washoo County Population 2008 2030	
5. Population and Percent Composition of Total Population by Generalized Age Groups	6
6. Consoneus Population Foresast by 5 year Age Cohort 2008 2030	6
7. Employment and Percent Composition of Total Establishment Based Employment by Industry Group	
Wachon County Establishment Based Employment 2008 2030	

#### Washoe County Comprehensive Plan

#### POPULATION ELEMENT

	Page
9. Washoe County Total Personal Income 2008-2030	10
10. Washoe County Per Capita Personal Income 2008-2030	11
11. 2007 Governor's Certified Population Estimates	12
12. 2007 Jurisdictional Percent of Total Population	12
13. Growth Increment Allocation	13
14. 2030 Jurisdictional Distribution of Population (of remaining growth increment)	13
15 Year 2030 Total Jurisdiction Forecasts	14

#### Acknowledgments

#### **Washoe County Board of County Commissioners**

Robert M. Larkin, Chair Bonnie Weber, Vice Chair Jim Galloway David E. Humke Kitty Jung

#### Office of the County Manager

Katy Simon, County Manager John Berkich, Assistant County Manager David Childs, Assistant County Manager

#### **Washoe County Planning Commission**

Christy Magers, Chair Dian VanderWell, Vice Chair Neal Cobb Roger Edwards Roy Hibdon Keith Lockard William Weber

#### **Washoe County Department of Community Development**

Adrian P. Freund, FAICP, Community Development Director

#### **Project Staff**

Donald J. Morehouse, Planner Sara DeLozier, Office Support Specialist Advanced Planning Staff

This page intentionally left blank.

#### Introduction

Nevada Revised Statutes, Section 278.170, requires that counties with populations in excess of 100,000 persons prepare a population element as part of their Comprehensive Plan. The purpose of the Population Element is to provide a method for entities to identify the projected growth in population and to set forth plans, policies and action programs through which the needs of the projected population will be met. The Washoe County Comprehensive Plan Population Element examines the population in terms of past and projected growth, generalized age groups, employment, income and land uses supported by the adopted land use plan through the year 2030-2038.

The impacts associated with projected growth patterns are related to the various subject areas of the Comprehensive Plan. In addition to the Population Element, the Conservation Element addresses issues related to aspects of archaeological and historic significance; scenic resources, land resources such as soils and topography; and water issues such as the availability and use of surface water and groundwater, the treatment of wastewater and urban storm water, flood control, floodplains, wetlands and fisheries; and air quality issues as they relate to strategies for dealing with the increased stationary and mobile emissions which are attributed to new growth. The Land Use and Transportation Element (LUTE) addresses issues related to adequately providing for the land use and transportation systems that will be needed for the projected housing and land use demands, while concurrently discouraging sprawled communities where the automobile is viewed as a necessity to obtain daily amenities. The Public Services and Facilities Element addresses issues relating to the provision of necessary services and infrastructure to support the existing and future population base of unincorporated Washoe County.

#### Population Forecasting Background

The Truckee Meadows Regional Planning Agency (TMRPA) Regional Plan (Regional Plan) sets forth requirements that each of the jurisdictions utilize Consensus Forecasting as the primary technique in developing a population forecast. Washoe County and its regional partners most recently developed the 2008–2018 Consensus Forecast with a 2018-2038 2008 - 2030 forecasted time frame that took into account the variables of population growth rates, age distribution, employment, and income. The previous Consensus Forecast (2003/2016/2025/2036) was developed in 2003/2016.

#### 2008 - 2030 Consensus Forecast

The <u>most current Consensus for Washoe County</u>, at the time of this writing is the <u>2008–2018</u> Consensus Forecast for Washoe County <u>which</u> uses a number of leading forecasts, which has several advantages over using a single source for forecasting population. The consensus approach minimizes the risk of large forecast errors and consensus forecasts consistently outperform individual forecasts across a range of variables. <u>Washoe County recognizes the use of the most current adopted version of the Washoe County Consensus Forecast for all master planning and regional planning activities.</u>

The most current Consensus for Washoe County is available at tmrpa.org, and is incorporated herein, by reference.

Five reputable sources of long-term forecasts for Washoe County were used: Global Insight, a national forecasting firm in Massachusetts that prepares national, state and county forecasts; NPA Data Services, Inc., a national forecasting firm in Arlington, VA that forecasts for every county in the United States, as well as state and national forecasts; Truckee Meadows Water Authority's Population and Employment Econometric Model; Woods and Poole, a national forecasting firm in Washington, DC that forecasts for every county in the United States, as well as state and national forecasts; and the 2006 State Demographer's Forecast.

The 2008 Consensus Forecast uses these sources and outlines the projected population, employment and income for Washoe County through the year 2030. The forecasts in this document are for all of Washoe County (Rone MSA) including both the cities of Rone and Sparks and the unincorporated areas of Washoe County, including Incline Village. A summary of the consensus forecast for Washoe County is shown in Table 1.

Table One: Washoe County Consensus Forecast Summary

Table 1

Year	Total Population	Total Establishment Based	Total Porconal	Por Capita
2008	410.027	Employment 201 260	\$ ('000) \$17,803,307	<del>\$43.041</del>
2010	437,439	<del>304,640</del>	\$10,322,433	\$44,832
2015 2020	483,803 528,654	<del>-338,685</del> <del>-373,960</del>	\$23,673,633 \$28,733,037	<del>\$49,823</del> <del>\$55,217</del>
<del>2025</del> <del>2030</del>	<del>573,332</del> <del>620,323</del>	<del>-410,670</del> <del>-440,883</del>	\$34,688,380 \$42,010,473	<del>\$61,058</del> <del>\$67,075</del>

The forecasts prepared by Global Insight, NPA Data Services, Inc., Truckee Meadows Water Authority, Woods and Poole, and the 2006 State Demographer's Forecast were compared for consistency and then averaged to arrive at a consensus number. When comparable numbers were not available from each of the five sources, only the numbers that were comparable were averaged. When less than five sources were used, it is noted in the text.

Table 2: Nevada State Demographer's 2006 Forecast

#### The 2006 Nevada State Demographer's

#### Forecast of Washoo County Population (2006 2030\*)

<del>Year</del>	Population Population
<del>2006</del>	406,223
2007	415,775
2008	4 <del>25,55</del> 4
2000	<del>435,535</del>
<del>2010</del>	<del>445,660</del>
<del>2011</del>	455,878
2012	4 <del>66,152</del>
<del>2013</del>	<del>476,300</del>
<del>2014</del>	<del>486,292</del>
<del>2015</del>	496,074
<del>2016</del>	<del>505,614</del>
<del>2017</del>	<del>514,856</del>
<del>2018</del>	<del>523,937</del>
<del>2019</del>	<del>532,567</del>
<del>2020</del>	<del>541,002</del>
2024	<del>540,150</del>
2022	<del>567,050</del>
<del>2023</del>	<del>564,695</del>
2024	<del>572,112</del>
<del>2025</del>	<del>570,290</del>
<del>2026</del>	<del>586,248</del>
*2027	<del>505,240</del>
* <del>2028</del>	<del>604,250</del>
*2020	<del>613,251</del>
*2030	<del>622,252</del>

Source: Washoe County and Nevada State Demographer.

\*Note The latest version (2007) of the Nevada State Demographer's Feresast is not available at time of printing the 2008 Consensus Feresast. The number of new persons added for each year from 2006 to 2026 was averaged (9,001) and applied to this existing forecast in order to extend the population figures to 2030.

Cooperatively, Washoe County and the Nevada State Demographer prepare annual population estimates for July 1 of each year.

#### **Population**

According to the 2008 Consensus Feresast, total population in Washee County is projected to grew from 410,037 in 2008 to 620,323 in 2030. This represents an average annual growth rate of 1.48 percent. The highest forecasted population for 2030 was 665,150 from NPA Data Services, Inc., and the lowest forecasted population was 539,220 from Woods and Poole. The 2008 and 2030 forecasted population by each source is shown in Table 3.

#### Table Three: Population by Forecast Source

Table 3
Population by Forecast Source

Forecast Source	2008 Population	2030 Population
Global Insight	414,900	649,710
NPA Data Services, Inc.	<del>417,440</del>	665,150
Truckee Meadows Water Authority (TMWA)	428,790	625,285
Woods and Poolo	<del>408,510</del>	530,220
2006 State Demographer's Forecast	<del>425,554</del>	622,252
Consensus Forecast (Five Sources)	419,037	- <del>620,323</del>

Source: Washes County, Clobal Insight, NPA, Woods and Poole, TMWA, and 2006 State Demographer's Forecast.

Most recent vital statistics from the Center for Health Data and Research Nevada State Health Division data show that the natural increase in population (i.e., births minus deaths) results in a "natural" growth rate of 0.71 percent per year. When sempared to the forecast for total population, which is projected to grow at an average annual rate of 1.48 percent, the remaining component of the growth rate that results from other factors (net in-migration) is 0.77 percent.

The consensus population forecast for each year is shown in Table 4.

#### Table Four: Washee County Population 2008 2030

Table 4
Washoe County Population 2008 – 2030

<del>Yoar</del>	Population Population
2008	4 <del>19,037</del>
2009	<del>428,105</del>
<del>2010</del>	<del>437,430</del>
<del>2011</del>	446,883
2012	4 <del>56,215</del>
<del>2013</del>	<del>465,550</del>
<del>2014</del>	<del>474,670</del>
<del>2015</del>	4 <del>83,803</del>
2016	492,789
<del>2017</del>	<del>501,705</del>
<del>2018</del>	<del>510,722</del>
<del>2019</del>	<del>519,742</del>
2020	<del>528,65</del> 4.
<del>2021</del>	<del>537,630</del>
2022	<del>546,515</del>
<del>2023</del>	<del>555,480</del>
2024	564,348
<del>2025</del>	<del>573,332</del>
<del>2026</del>	<del>582,242</del>
<del>2027</del>	<del>591,692</del>
<del>2028</del>	<del>601,181</del>
<del>2020</del>	<del>610,725</del>
<del>2030</del>	620,323

Source: Washee County, NPA, Global Insight, Woods and Poole, TMWA, and 2006 State Demographer's Forecast.

According to the 2008 Consensus Forecast, the age distribution of the population is expected to chift over the next two decades. Changes of note include the centinued aging of the baby becomer population, a decrease in the working group (ages 20 64) and a marked increase in the retired group (ages 65 and older). Population by sehert data is available from Global Insight, NPA Data Services, Inc. and Woods and Poole, however, this data is not available from TMWA or the 2006 State Demographer's Forecast. Population by 5-year Age Cohort for 2008 - 2030 is shown in Table 6 on page 7.

Table Five: Population and Percent Composition of Total Population by Generalized Age Groups

Table 5

Population and Percent Composition of Total Population by Generalized Age Groups

·		2008		2030
Generalized Age Group	Population	Percent of Total	Population	Percent of Total
Preschool (Ages 0-1)	20,243	<del>7%</del>	<del>43,483</del>	7%
School (Ages 5-10)	<del>83,011</del>	<del>20%</del>	<del>123,483</del>	20%
Working (Ages 20-64)	251,731	<del>61%</del>	344,293	<del>56%</del>
Retired (Ages 65 and elder)	48,753	<del>12%</del>	<del>106,767</del>	17%
Totals*	413,638	<del>100%</del>	<del>618,026</del>	<del>100%</del>

Source: Washoe County, Global Insight, NPA and Woods and Pools,

Note: \*Population by cohort is not available from Truckee Meadows Water Authority or 2006 State Demographer's Forecast

Table Six: Consensus Population Forecast by 5 year Age Cohort 2008 2030

Table 6
Consonsus Population Forecast by 5 year Age Cohort 2008 2030

Aga	2008	2000	2040	2011	2012	2013	2014	2045	2046	2017	2048
0.4	29,243	29,940	30,493	31,130	31,783	32,440	33,087	33,743	34,380	35,020	35,637
59	27,427	27,950	28,637	29,257	29,893	30,543	31,247	31,817	32,453	33,133	33,807
10 14	27,437	27,760	28,070	28,300	28,787	20,277	20,800	30,307	32,257	31,643	32,300
<del>15 <b>1</b>9</del>	29,047	29,453	29,780	30,213	30,570	30,887	31,280	31,643	31,973	32,643	32,913
20-24	20,347	30,203	31,107	31,023	32,600	33,337	23,777	34,160	34,640	35,057	35,300
25 49	28,673	29,310	30,080	30,620	31,237	31,810	32,500	33,280	33,967	34,653	35,200
30-34	27,580	28,097	28,430	29,050	29,550	30,157	30,780	31,537	32,033	32,637	33,203
35 39	29,060	29,193	29,443	29,760	30,170	30,753	31,227	31,537	32,673	32,673	33,307
40-44	28,977	29,040	29,323	29,637	29,930	30,113	30,227	30,467	30,750	31,140	31,683
<del>45 40</del>	31,087	31,340	31,367	31,367	31,423	31,503	31,760	32,240	32,733	33,223	33,607
<del>50 \$</del> 4	29,837	30,267	30,773	31,170	31,507	31,793	32,093	32,193	32,250	32,380	32,530
<del>55 80</del>	25,003	26,623	27,150	27,680	28,103	28,640	28,013	20,273	20,557	20,703	20,000
60 d4	21,177	22,110	23,047	23,813	24,323	24,830	25,453	25,067	26,463	26,953	27,387
65 do	46,137	16,973	<del>17,790</del>	18,643	19,570	20,447	21,203	22,013	22,670	23,087	23,520
70-74	11,883	12,370	12,890	13,440	14,087	14,733	15,047	16,020	16,693	17,363	18,167
75+	20,733	21,627	22,613	23,673	24,817	26,040	27,337	28,863	30,100	31,680	33,290
Total	413,638	422,256	430,993	439,766	448,530	457,303	465,821	475,150	485,592	493,078	501,931

Page 7

#### Table Six: Consensus Population Forecast by 5 year Age Cohort 2008 2030 (continued)

Age	2019	2020	2021	2022	2023	2024	2025	2026	2027	2028	2029	2030
<del>0 4</del>	36,200	36,023	37,557	38,400	38,837	30,483	40,157	40,820	41,400	42,133	42,817	48,483
<del>5 9</del>	34,487	35,157	35,833	36,487	37,140	37,770	38,420	39,053	39,710	40,330	40,950	41,583
<del>10-14</del>	33,033	33,613	34,280	34,080	35,700	36,407	37,120	37,820	38,513	30,157	30,703	40,423
15 19	33,410	34,127	34,813	35,523	36,263	37,077	37,727	38,463	39,240	39,990	40,737	41,477
20-24	35,850	36,227	36,593	37,030	<del>37,610</del>	38,140	38,967	39,753	40,580	41,393	42,287	42,970
25 29	35,540	35,777	36,130	36,397	36,580	36,877	37,083	37,277	37,500	38,007	38,467	39,260
30-34	33,927	34,710	35,430	36,127	36,683	36,993	37,230	37,557	37,793	38,073	38,470	38,750
<del>35-30</del>	33,073	34,767	35,320	35,073	36,627	37,430	38,327	30,137	30,023	40,673	41,167	41,603
40-44	32,127	32,377	32,957	33,423	34,027	34,643	35,407	35,917	36,530	37,250	38,123	39,090
<del>45-40</del>	33,057	34,413	34,050	35,570	36,357	37,037	37,550	38,380	30,150	30,877	40,637	41,530
50 54	32,860	33,377	33,023	34,443	34,880	35,257	35,770	36,330	37,007	37,650	38,187	38,537
<del>55-59</del>	30,230	30,253	30,263	30,317	30,403	30,643	31,063	31,490	31,903	32,173	32,393	32,723
60 64	27,657	27,003	28,287	28,527	28,737	28,980	29,033	29,067	29,153	20,227	29,447	20,830
<del>65-69</del>	24,083	24,527	24,960	25,397	25,787	26,017	26,317	26,563	26,763	26,937	27,167	27,187
<del>70 74</del>	48,803	40,460	20,013	20,340	20,720	21,187	21,583	21,040	22,327	22,667	22,863	23,137
<del>75+</del>	34,947	36,667	38,447	40,400	42,393	44,353	46,370	48,343	50,270	52,313	54,397	56,443
Total	511,174	520,368	529,756	539,124	548,744	558,294	568,124	577,910	587,852	597,850	607,902	618,026

Source: Wachee County, NPA, Clobal Ineight and Woode and Peole.

Note: Population by cohort is not available from Truckee Meadows Water Authority or 2006 State

Demographer's Forecast, therefore the total population number is slightly lower than the

Washoe County Consensus Forecast figures.

#### **Employment**

According to the 2008 Concensus Forecast, employment for all of Washoo County is projected to grow from 201,360 in 2008 to 440,883 in 2030. This represents an average annual growth rate of 1.6 percent. The 2008 and 2030 forecasted employment and percent of total employment by industry group is shown below in Table 7. To allow for consistency within employment sectors, only employment data from NPA Data Services and Woods and Peole forecasts was used.

Table Seven: Employment and Percent Composition of Total Establishment Based Employment by Industry Group

Table 7
Employment and Percent Composition of Total
Establishment Based Employment by Industry Group

Employment by Industry	-20	108	20	30.
Group	<del>Jobs</del> -	Percent of Total	<del>Jobs</del>	Percent of Total
Natural Resources	2,833	<del>1%</del>	<del>5,007</del>	<del>1%</del>
Construction	26,458	9%	38,558	9%
Manufacturing	<del>16,656</del>	<del>6%</del>	26,553	6%
Transportation, Communication and Public Utilities	<del>15,748</del>	5%	23,204	5%
	14,377	5%	25,568	6%
Rotail Trade	37,004	13%	60,567	13%
Finance, Insurance, & Real Estate	20,003	11%	49,586	11%
Services	116,930	40%	179,688	40%
Gevernment	29,391	10%	41,055	9%
<del>Totals</del>	201,360	100%	440,883	100%

Source: Washoe County, NPA and Woods and Poole.

Note: The employment data include wage and salary workers, proprietors, private household employees, and miscellaneous workers of full and part time jobs. Because part time workers are included, a person holding two part time jobs would be counted twice. Jobs are counted by place of work and not place of residence of the worker. Therefore, a job in the Reno Metropolitan Area is counted in Washoe County, regardless of where the worker resides. Due to rounding, the "Percent of Total" may not add up to 100%.

Industry sectors remain remarkably stable from 2008 to 2030. An increase is seen in Wholesale Trade, up from 5% to 6%, while the Government sector suffers a slight decline, from 10% to 0%. The industries that represent the largest persentage of total employment in 2030 are Services, Finance, Incurance and Real Estate (FIRE) and Retail Trade. The largest numeric increase is in the Services sector, up 62,758 jobs, followed by Retail Trade, with an increase of 22,633 jobs.

The industries that represent the smallest percentage of total employment in 2030 are Natural Resources, Manufacturing, Wholesale Trade and Transportation, Communication and Public Utilities. The smallest numeric increase is seen in the Natural Resources category (comprised of Mining, Agricultural Services, Other and Farm Based employment sectors) with an increase of just 2,174 jobs. Transportation, Communication and Public Utilities has the second smallest numeric increase over time, at 7,456 jobs.

The consensus employment forecast by year is listed in Table 8.

#### Table Eight: Washoe County Establishment Based Employment 2008 2030

Table 8
Washoo County Establishment Resed Employment 2008 2030

Year	ent Based Employment 2008 2030 Employment
<del>2008</del>	<del>291,360</del>
<del>2000</del>	<del>208,100</del>
<del>2010</del>	<del>304,640</del>
<del>2011</del>	<del>311,455</del>
2012	318,360
<del>2013</del>	<del>325,030</del>
<del>2014</del>	<del>331,975</del>
<del>2015</del>	<del>338,685</del>
2016	345,695
<del>2017</del>	<del>352,720</del>
<del>2018</del>	<del>359,789</del>
2019	<del>366,860</del>
2020	373,960
<del>2021</del>	<del>281,000</del>
<del>2022</del>	388,580
<del>2023</del>	<del>395,785</del>
2024	403,370
<del>2025</del>	<del>410,670</del>
<del>2026</del>	<del>418,360</del>
2027	426,120
2028	433,960
<del>2020</del>	441,990
2030	449,883

Source: Washoe County, NPA and Woods and Pools.

Note: Total establishment based employment is based on NPA Data Services, Inc. and Woods and Pools fereseate. The Truckes Meadews Water Authority fereseat description data regarding employment.

#### Income

According to the 2008 Consensus Forecast, total personal income is expected to grow from \$17,803,307 in 2008 to \$42,010,473 in 2030. This represents the total personal income received by persons from wages and salaries, other labor income, and transfer payments less personal contributions for social insurance as adjusted for place of residence. All personal income data are presented in 2004 dellars. This is used to measure the "real" change in earnings and income when inflation is taken into account. The consensus forecast for total personal income for each year is shown in Table 9.

Table Nine: Washoe County Total Personal Income 2008 2030

Table 9
Washen County Total Personal Income 2008 2030

<del>Yoar</del>	Total Personal Income \$ ('000)
2008	<del>17,803,397</del>
2000	<del>18,550,337</del>
<del>2010</del>	<del>10,322,433</del>
<del>2011</del>	20,147,713
<del>2012</del>	21,002,110
<del>2013</del>	21,852,070
<del>2014</del>	22,757,953
<del>2015</del>	<del>23,673,633</del>
<del>2016</del>	24,635,127
<del>2017</del>	<del>25,626,317</del>
<del>2018</del>	<del>26,646,637</del>
<del>2019</del>	<del>27,675,017</del>
<del>2020</del>	28,733,037
<del>2021</del>	20,840,343
<del>2022</del>	30,987,837
<del>2023</del>	<del>32,169,760</del>
<del>2024</del>	33,402,743
<del>2025</del>	<del>24,688,280</del>
<del>2026</del>	<del>36,023,317</del>
<del>2027</del>	<del>37,477,263</del>
2028	38,948,053
<del>2020</del>	4 <del>0,472,320</del>
2030	4 <del>2,010,473</del>

Source: Washoe County, NPA, Global Insight and Woods and Pools.

Note: Total personal income is based on Global Insight, NPA Data Services, Inc. and Woods and Pools forecasts. The Truckes Meadows Water Authority forecast or 2006 State Demographer's Forecast does not provide data regarding income.

The consensus forecast for per capita personal income for each year is listed below:

Table Ten: Washee County Per Capita Personal Income 2008 2030

Table 10
Washoe County Per Capita Personal Income 2008 –2030

<del>Yoar</del>	Per Capita Personal Income
2008	43,041
2000	<del>43,031</del>
2010	44,832
2011	4 <del>5</del> ,81 <del>5</del>
2012	46,824
2013	4 <del>7,785</del>
2014	49,855
2015	49,823
2016	50,732
2017	<del>51,072</del>
2018	52,088
2019	54,140
2020	55,217
2021	<del>56,328</del>
2022	<del>57,478</del>
2023	58,624
2024	59,830
2025	61,059
2026	62,334
2027	63,753
2028	65,147
2020	66,577
2030	67,975

Source: Washoe County, Global Insight, NPA and Woods and Pools.

Note: Total per capita personal income is based on Global Insight, NPA Data Services, Inc. and Woods and Peele forecasts. The Truckee Meadows Water Authority forecast and 2006 State Demographer's Forecast does not provide data regarding income.

#### Jurisdictional Splits

Rone, Sparks and Washee County use the Geverner's certified population estimates of 2007 as a starting point for determining jurisdictional forecasts for the year 2030.

Table Eleven: 2007 Governor's Certified Population Estimates

Table 14
2007 Governor's Certified Population Estimates

	2001 Set of the Continue Topulation Committee		
•	Washoe County Total 2007	4 <del>18,061</del>	
	Reno City Total 2007	220,613	
	Sparks City Total 2007	<del>80,440</del>	
	Unincorporated Washoo County Total 2007	<del>107,900</del>	

In 2007, each jurisdiction contained the following percent of total population:

Table Twelve: 2007 Jurisdictional Percent of Total Population

Table 12
2007 Jurisdictional Percent of Total Population

Rene Percent of Total	<del>52.77%</del>
Sparks Percent of Total	<del>21.40%</del>
Unincorporated Washoe County Percent of Total	<del>25.83%</del>

An analysis of historic census and estimated population figures since 1980 shows these jurisdictional percentages have remained relatively stable over time, with little apparent impact attributable to previous regional plans (prior to the 2007 Truskee Meadews Regional Plan Update) or conforming jurisdiction master plans.

In the 2008 Concensus Forecast, there was a decire to reflect a potential impact of the 2007 Truckee Meadows Regional Plan on jurisdictional shares of population through the year 2030. The influence of plan policies on growth and development patterns, and the possible impacts on future settlement patterns are the subject of significant debate and reflect a different approach to forecasting in a multi-jurisdictional environment than forecasts based on a more reflection and continuation of historic trends. While all forecasts reflect inherent uncertainties, especially in regions with highly variable decadal growth rates, forecasts associated with regional plan policies can provide a useful guide, over time, as to the effectiveness and need for amendment of such growth policies.

The year 2030 Washes County Consensus Foresast of 620,342 persons exceeds the 2007 Governor's certified estimate of 418,061 by a growth increment of 202,262 persons.

Reno, Sparks and Washoe County have decided to allocate the growth increment of 202,262 persons in the following manner:

Table Thirteen: Growth Increment Allocation-

#### Table 13

OTOTICI III OTOTICI III OTOTICI			
25% of Growth Increment (50,566 persons) at	Allocate to Centers, TOD Corridors, Emerging		
<del>Yoar 2030</del>	Employment Centers in Rone and Sparks		
75% of Growth Increment (151,696 persons) at	Allocate based on adjusted jurisdictional shares		
<del>Year 2030</del>	of population of 50% City of Reno, 24% City of		
	Sparks and 26% Unincorporated Washoo		

The approach that allocates 25% of the growth increment to Centers, TOD Corridors and Emerging Employment Centers recognizes that the 2007 Regional Plan policies have increasing impact ever time. Thus, the growth increment attributed to those policies increases from 2008 to 2030 in a linear fachion. Interpolation of jurisdictional population forecasts from 2008 to 2030 is the responsibility of each jurisdiction and is addressed in local population master plan elements, if desired. This consensus forecast establishes only the beginning (2007 certified estimates) and end points (allocated 2030 consensus forecast by jurisdiction) of that forecast series for each jurisdiction through the year 2030.

Analysis of the 25% population increment (50,566 persons) allocated to each jurisdiction's Centers, TOD Corridors and Emerging Employment Centers (EEC's) yielded the following assumptions based on corridor, center and emerging employment center land areas and density accumptions:

- 21.3% of the increment will be allocated to the City of Rone (43,082 persons);
- 3.7% of the increment will be allocated to the City of Sparks (7,484 persons).

While the City of Sparks has major emerging employment centers in its jurisdiction, it is recognized that these EEC's have lower densities than centers and corridors and that these EEC's are located in or near to Sparks' traditional growth areas. Sparks' EEC's, however, are extremely important to jobs housing balance and trip reduction policies.

In the future, Washee County is expected to designate at least two Secondary Transit Corridors and to designate Infill Opportunity Areas under the policies of the 2007 Regional Plan. Under the forecast approach of the Consensus Forecast, Washee County may analyze the impact of these designations and include any appropriate and related population shares in its Population Element to be submitted to the Regional Planning Agency. Washee County may also consider in the future approved but not built development as a component of its Population Element.

Allocation of the remaining (non-centers, corridors and EEC) growth increment (75% or 151,596 persons) to the jurisdictions is based upon a minor modification of the historic jurisdictional distribution of population, as follows:

Table Fourteen: 2030 Jurisdictional Distribution of Population (of remaining growth increment)

Table 14
2030 Jurisdictional Distribution of Population (of remaining growth increment)

Ecos our our out of the date of the paradon of	or roundmini Br	on an information
City of Rone Year 2030 Allocation	50%	75,848 percens
City of Sparks Year 2030 Allocation	24%	26,407 percens
Unincorporated Washoe County Year 2030 Allocation	26%	39,441 persons

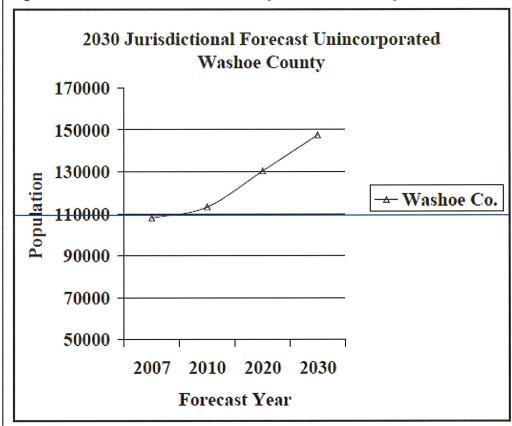
#### Table Fifteen: Year 2030 Total Jurisdiction Forecasts

Table 15

Vear 2030 Total Jurisdiction Forecasts

Total Edge Total Gallodiotici T Grocketo				
Jurisdiction .	2007 Certified	Centers, Corridors	Remaining	2030 Jurisdiction
	Estimates	and EEC Increment	Increment	Forecast
Reno	<del>220,613</del>	4 <del>3,082</del>	<del>75,848</del>	<del>339,543</del>
<del>Sparks</del>	80,440	7,484	<del>36,407</del>	<del>133,340</del>
Unincorporated	<del>107,000</del>		<del>30,441</del>	<del>147,440</del>
Washoe County				
Total County	418,061	<del>50,566</del>	<del>151,696</del>	<del>620,323</del>

Figure 1: 2030 Jurisdictional Forecast Unincorporated Washee County



#### Washoe County Comprehensive Plan

POPULATION ELEMENT

This page left intentionally blank.

WMPA20-0006 Attachment C Planning Commission Staff Report



### Planning Commission Staff Report

eting Date: August 4, 2020 Agenda Item: 9E

MASTER PLAN AMENDMENT CASE NUMBER: WMPA20-0006 (Population Element)

BRIEF SUMMARY OF REQUEST: To amend the Washoe County Master Plan, Population

Element to conform to the adopted 2019 Truckee Meadows Regional Plan (TMRP) by including language recognizing the use of the most current adopted Washoe County Consensus Forecast and removing specific data from the previous Washoe County Consensus Forecast.

STAFF PLANNER: Planner's Name: Roger Pelham, Senior Planner

Phone Number: 775.328.3622

E-mail: rpelham@washoecounty.us

#### **CASE DESCRIPTION**

For possible action, hearing, and discussion to initiate and approve an amendment to the Washoe County Master Plan, Population Element to conform to the adopted 2019 Truckee Meadows Regional Plan (TMRP) by including language recognizing the use of the most current adopted Washoe County Consensus Forecast, and removing specific data from the previous Washoe County Consensus Forecast, and, if approved, authorize the chair to sign a resolution to this effect.

Applicant: Washoe County Planning and Building Division

Citizen Advisory Board: All CAB

Development Code: Authorized in Article 820, Master Plan Amendments

Commission District: All Commission Districts

STAFF RECOMMENDATION

INITIATE

INITIATE AND RECOMMEND APPROVAL

DO NOT INITIATE

#### **POSSIBLE MOTION**

I move that, after giving reasoned consideration to the information contained in the staff report and information received during the public hearing, the Washoe County Planning Commission adopt the resolution included as Exhibit A to this staff report to initiate and amend the Master Plan as set forth in Master Plan Amendment Case Number WMPA20-0006 having made the following six findings in accordance with Washoe County Code Section 110.820.15(d). I further move to certify the resolution and the proposed Master Plan Amendments in WMPA20-0006 as set forth in this staff report for submission to the Washoe County Board of County Commissioners and authorize the chair to sign the resolution on behalf of the Planning Commission.

(Motion with Findings on Pages 5 and 6)

#### **Staff Report Contents**

Explanation of a Master Plan Amendment	2
Background	3
Findings	4
Citizen Advisory Board (CAB) and Neighborhood Meeting	5
Public Notice	5
Recommendation	5
Motion	5
Appeal Process	6

#### **Exhibit Contents**

Resolution	Exhibit A
TMRPA Memo	Exhibit B

#### **Explanation of a Master Plan Amendment**

The purpose of a master plan amendment application is to provide a method of review for requests to amend the master plan.

The Master Plan guides growth and development in the unincorporated areas of Washoe County, and consists of three volumes. By establishing goals and implementing those goals through policies and action programs, the Master Plan addresses issues and concerns both countywide and within each community. Master plan amendments ensure that the Master Plan remains timely, dynamic, and responsive to community values. The Washoe County Master Plan can be accessed on the Washoe County website at http://www/washoecounty.us, select Departments, Planning and Building, then Planning Documents (Master Plan, Regulatory Zone) - or it may be obtained at the front desk of the Washoe County Planning and Building Division.

<u>Volume One</u> of the master plan outlines six countywide priorities through the year 2025. These priorities are known as elements and each is summarized below. The Land Use and Transportation Element, in particular, plays a vital role in the analysis of a master plan amendment.

- <u>Population Element.</u> Projections of population, housing characteristics, trends in employment, and income and land use information for the County.
- <u>Conservation Element.</u> Information, policies and action programs, and maps necessary for protection and utilization of cultural and scenic, land, water, air and other resources.
- <u>Land Use and Transportation Element.</u> Information, policies and action programs, and maps defining the County's vision for development and related transportation facilities needed for the forecasted growth, and protection and utilization of resources.
- <u>Public Services and Facilities Element.</u> Information, policies and action programs, and maps for provision of necessary services and facilities (i.e. water, sewer, general

government and public safety facilities, libraries, parks, etc.) to serve the land use and transportation system envisioned by the County.

- <u>Housing Element.</u> Information, policies and action programs, and maps necessary to provide guidance to the County in addressing present and future housing needs.
- Open Space and Natural Resource Management Plan Element. Information, policies and action programs, and maps providing the necessary framework for the management of natural resources and open spaces.

<u>Volume Two</u> of the Master Plan consists of 13 Area Plans, which provide detailed policies and action programs for local communities in unincorporated Washoe County relating to conservation, land use and transportation, public services and facilities information, and maps.

<u>Volume Three</u> of the Master Plan houses Specific Plans, Joint Plans and Community Plans that have been adopted by the Washoe County Board of County Commissioners. These plans provide specific guiding principles for various districts throughout unincorporated Washoe County.

Requests to amend the Master Plan may affect text and/or maps within one of the six Elements, one of the 13 Area Plans, or one of the Specific Plans, Joint Plans or Community Plans. Master plan amendments require a change to the Master Plan and are processed in accordance with Washoe County Chapter 110 (Development Code), Article 820, Amendment of Master Plan.

When making a recommendation to the Washoe County Board of County Commissioners to adopt a master plan amendment, the Planning Commission must make at least three of the five findings as set forth in Washoe County Code (WCC) Section 110.820.15(d). If a military installation is required to be noticed, then an additional finding of fact pursuant to WCC Section 110.820.15(d)(6) is required. If there are findings relating to master plan amendments contained in the Area Plan in which the subject property is located, then the Planning Commission must also make all of those findings. A recommendation to adopt the master plan amendment requires an affirmative vote of at least 2/3's of the Planning Commission's total membership.

#### **Background**

- October 10, 2019 TMRP adopted
- May 28, 2020 TMRPA provided conformance review. Master plan must agree with the Regional Plan in accordance with NRS 278.028
- Tasked with bringing the following items immediately into conformance including, "Include language recognizing the use of the most current adopted Washoe County Consensus Forecast."

The following is Goal "PG3" is found on page 84 of the Regional Plan.

#### PG 3 - Use of the Consensus Forecast for Planning

All local government and affected entity master plans, facilities plans, and other similar plans shall utilize the adopted Consensus Forecast and the associated spatial disaggregation as the primary source for determining future regional population and employment demand for the formulation of goals, policies, and facilities and service plans.

The Regional Plan recognizes that some affected entities, due to service area size or targeted services, need to utilize additional or supplementary population data. If these affected entities utilize additional or supplementary population data, the source and methodology must be clearly described in master plans, facilities plans, and other similar plans. These plans must clearly relate back to the adopted Consensus Forecast.

The Truckee Meadows Regional Planning Agency (TMRPA) adopted the 2019 Truckee Meadows Regional Plan (TMRP), which covers unincorporated Washoe County except area in the Tahoe basin and federally-recognized tribes. The plan "focuses on the coordination of master planning in Washoe County as it relates to population, regional form and land use pattern. Public facilities and service provision, natural resources, and intergovernmental coordination."

TMRPA staff found specific TMRP policies that were not included in the Washoe County Master Plan. Washoe County seeks to undertake a comprehensive master plan update in the coming year, however TMRPA requested that certain policies be updated in the short term. The proposed amendment addresses the requirements of the Population Element noted in that correspondence (see Exhibit B). Necessary changes, as identified by regional staff, are to "Include language recognizing the use of the most current adopted Washoe County Consensus Forecast." In the currently-adopted Population Element, the specific numbers and statistics from the consensus forecast are included and constitute many pages of text and tables. This also created a situation in which the Population Element was out-of-date each time that a new Consensus Forecast was completed, typically every two years.

For this reason, simply eliminating the specific numbers within the Population Element and referring to the most recently-adopted Consensus Forecast will allow the Population Element to remain up-to-date without constant amendment and will also simplify the Population Element itself. The amendment consists of, deleting pages 4 through 12 of the Population Element, with the inclusion of the statement, "Washoe County recognizes the use of the most current adopted version of the Washoe County Consensus Forecast for all master planning and regional planning activities." This new language is included under the heading of "Consensus Forecast" in the proposed Population element, attached to this report at Exhibit A.

#### **Findings**

WCC Section 110.820.15(d) requires the Planning Commission to make at least three of the six findings of fact to recommend approval of the amendments to the Washoe County Board of County Commissioners. The following findings and staff comments on each finding are presented for the Planning Commission's consideration:

- 1. <u>Consistency with Master Plan.</u> The proposed amendment is in substantial compliance with the policies and action programs of the Master Plan.
  - Staff Comment: The proposed amendment brings the Population Element of the Washoe County Master Plan into conformance with the currently adopted Truckee Meadows Regional Plan per NRS 278.028.
- 2. <u>Compatible Land Uses.</u> The proposed amendment will provide for land uses compatible with (existing or planned) adjacent land uses, and will not adversely impact the public health, safety or welfare.
  - Staff Comment: This amendment does not change land uses within Area Plans. This amendment does not adversely impact the public health, safety, or welfare.
- 3. Response to Changed Conditions. The proposed amendment responds to changed conditions or further studies that have occurred since the plan was adopted by the Board of County Commissioners, and the requested amendment represents a more desirable utilization of land.
  - Staff Comment: Approximately every two years a new Washoe County Consensus Forecast is completed. This amendment responds to that ever-changing condition, each time that a new forecast is conducted.

- 4. <u>Availability of Facilities.</u> There are or are planned to be adequate transportation, recreation, utility, and other facilities to accommodate the uses and densities permitted by the proposed master plan designation.
  - Staff Comment: This amendment does not seek to change any densities within the master plan.
- 5. <u>Desired Pattern of Growth.</u> The proposed amendment will promote the desired pattern for the orderly physical growth of the County and guides development of the County based on the projected population growth with the least amount of natural resource impairment and the efficient expenditure of funds for public services.
  - Staff Comment: The amendment is intended to guide development of the County based on the projected population growth by utilizing data from the most recent consensus forecast.
- 6. <u>Effect on a Military Installation.</u> The proposed amendment will not affect the location, purpose and mission of the military installation.
  - Staff Comment: The proposed amendment will not affect the location, purpose, and mission of any military installation, within Washoe County.

#### Citizen Advisory Board (CAB) and Neighborhood Meeting

NRS 278.210(2) and WCC Section 110.820.20 require a neighborhood meeting for any proposed master plan amendment. Because the amendments have a county-wide effect, individual CAB's were not presented with the proposed amendments. Instead, a combined open house and neighborhood meeting was held at the Washoe County Administrative Complex, 1001 East Ninth Street in Reno on July 22, 2020 from 5:00 pm to 6:30 pm. Staff will provide the Planning Commission a summary of all applicable concerns raised at the neighborhood meeting.

#### **Public Notice**

Notice for master plan amendments must be given in accordance with the provisions of Nevada Revised Statutes 278.210(1), as amended and WCC Section 110.820.23. Notice was provided in a newspaper of general circulation within Washoe County at least 10 days before the public hearing date. A legal ad was placed with the Reno Gazette-Journal for July 24, 2020.

#### Recommendation

It is recommended that the Washoe County Planning Commission adopt the resolution contained at Exhibit A of this staff report to initiate and amend the Master Plan as set forth in Master Plan Amendment Case Number WMPA20-0006. It is further recommended that the Planning Commission forward the master Plan amendment to the Washoe County Board of County Commissioners for their consideration of adoption. The following motion is provided for your consideration:

#### **Motion**

I move that, after giving reasoned consideration to the information contained in the staff report and information received during the public hearing, the Washoe County Planning Commission adopt the resolution contained at Exhibit A of this staff report to initiate and amend the Master Plan as set forth in Master Plan Amendment Case Number WMPA20-0006 having made the following six findings in accordance with Washoe County Code Section 110.820.15(d). I further move to certify the resolution and the proposed Master Plan Amendments in WMPA20-0006 as set forth in this staff report for submission to the Washoe County Board of County

Staff Report Date: July 20, 2020

Commissioners and authorize the chair to sign the resolution on behalf of the Planning Commission.

- 1. <u>Consistency with Master Plan.</u> The proposed amendment is in substantial compliance with the policies and action programs of the Master Plan.
- 2. <u>Compatible Land Uses.</u> The proposed amendment will provide for land uses compatible with (existing or planned) adjacent land uses, and will not adversely impact the public health, safety or welfare.
- 3. Response to Change Conditions. The proposed amendment responds to changed conditions or further studies that have occurred since the plan was adopted by the Board of County Commissioners, and the requested amendment represents a more desirable utilization of land.
- 4. <u>Availability of Facilities.</u> There are or are planned to be adequate transportation, recreation, utility, and other facilities to accommodate the uses and densities permitted by the proposed Master Plan designation.
- 5. <u>Desired Pattern of Growth.</u> The proposed amendment will promote the desired pattern for the orderly physical growth of the County and guides development of the County based on the projected population growth with the least amount of natural resource impairment and the efficient expenditure of funds for public services.
- 6. <u>Effect on a Military Installation.</u> The proposed amendment will not affect the location, purpose and mission of a military installation.

#### **Appeal Process**

Planning Commission action will be effective 10 calendar days after the written decision is filed with the Secretary to the Planning Commission and mailed to the original applicant, unless the action is appealed to the Washoe County Board of County Commissioners, in which case the outcome of the appeal shall be determined by the Washoe County Board of County Commissioners. Any appeal must be filed in writing with the Planning and Building Division within 10 calendar days from the date the written decision is filed with the Secretary to the Planning Commission and mailed to the original applicant.

Applicant: Washoe County Planning and Building Division, Attn: Mojra Hauenstein,

1001 E. 9<sup>th</sup> Street, Reno, NV 89512

Staff Report xc: Washoe County Community Services Department, Attn: David Solaro,

1001 E. 9th Street, Reno, NV 89512

Washoe County Planning and Building Division, Attn: Trevor Lloyd, 1001

E. 9th Street, Reno, NV 89512



#### RESOLUTION OF THE WASHOE COUNTY PLANNING COMMISSION

## ADOPTING AMENDMENTS TO THE WASHOE COUNTY MASTER PLAN, POPULATION ELEMENT (WMPA20-0006), AND RECOMMENDING ITS ADOPTION TO THE BOARD OF COUNTY COMMISSIONERS

#### Resolution Number 20-20

Whereas, Master Plan Amendment Case Number WMPA20-0006 came before the Washoe County Planning Commission for a duly noticed public hearing on August 4, 2020; and

Whereas, the Washoe County Planning Commission heard public comment and input from both staff and the public regarding the proposed master plan amendment; and

Whereas, the Washoe County Planning Commission gave reasoned consideration to the information it received regarding the proposed master plan amendments;

Whereas, the Washoe County Planning Commission has made the following findings necessary to support adoption of the proposed Master Plan Amendment Case Number WMPA20-0006, as set forth in NRS chapter 278 and Washoe County Code Chapter 110 (Development Code), Article 820;

#### Washoe County Code Section 110.820.15 (d) Master Plan Amendment Findings

- 1. <u>Consistency with Master Plan.</u> The proposed amendment is in substantial compliance with the policies and action programs of the Master Plan.
- 2. <u>Compatible Land Uses.</u> The proposed amendment will provide for land uses compatible with (existing or planned) adjacent land uses, and will not adversely impact the public health, safety or welfare.
- 3. Response to Change Conditions. The proposed amendment responds to changed conditions or further studies that have occurred since the plan was adopted by the Board of County Commissioners, and the requested amendment represents a more desirable utilization of land.
- 4. <u>Availability of Facilities.</u> There are or are planned to be adequate transportation, recreation, utility, and other facilities to accommodate the uses and densities permitted by the proposed Master Plan designation.
- 5. <u>Desired Pattern of Growth.</u> The proposed amendment will promote the desired pattern for the orderly physical growth of the County and guides development of the County based on the projected population growth with the least amount of natural resource impairment and the efficient expenditure of funds for public services.
- 6. <u>Effect on a Military Installation.</u> The proposed amendment will not affect the location, purpose and mission of the military installation.

Whereas, the Washoe County Planning Commission approval was by a minimum of 2/3 of the total membership as required by statute:

Now, therefore, be it resolved that pursuant to NRS 278.210(3):

- (1) Subject to approval by the Washoe County Board of County Commissioners and a finding of conformance with the Truckee Meadows Regional Plan, the Washoe County Planning Commission does hereby adopt Master Plan Amendment Case Number WMPA20-0006, comprised of the Population Element as included at Exhibit A to this resolution, descriptive matter and other matter intended to constitute the amendments as submitted at the public hearing noted above; and,
- (2) To the extent allowed by law, this approval is subject to the conditions adopted by the Planning Commission at the public hearing noted above.

A certified copy of this resolution shall be submitted to the Board of County Commissioners and any appropriate reviewing agencies in accordance with NRS 278.220.

ADOPTED on August 4, 2020	
	WASHOE COUNTY PLANNING COMMISSION
ATTEST:	
Trevor Lloyd, Secretary	Larry Chesney, Chair
Attachment: Exhibit A – Population Element	

#### Exhibit A - WMPA20-0006

Strikethrough = to be deleted

<u>Underline</u> = to be added



### Department of Community Development

# Comprehensive Plan Population Element



Post Office Box 11130, Reno, NV 89520-0027 – 1001 E. Ninth St., Reno, NV 89512 Telephone: 775.328.6100 – Fax: 775.328.6133 – www.washoecounty.us/comdev/



### Department of Community Development

# Comprehensive Plan Population Element

This document is one of a series that, as adopted, constitutes a part of the Master Plan for Washoe County, Nevada. This document is available for \$10.00 from the Washoe County Department of Community Development. If you have a copy of the Washoe County Comprehensive Plan notebook, please place this behind the Population Element tab. The Washoe County Comprehensive Plan can also be found on our department's website.

In accordance with Article 820 of the Washoe County Development Code, the Population Element (CP06-018) was adopted by Resolution No. 08-19 of the Washoe County Planning Commission on October 7, 2008, by the Washoe County Commission on November 10, 2008 and found in conformance with the Truckee Meadows Regional Plan by the Regional Planning Commission on January 14, 2009. Copies of the adopting resolutions are kept in the Washoe County Planning Commission and Washoe County Commission archival files.

POPULATION ELEMENT

This page intentionally left blank.

#### Contents

	Page
Acknowledgments	V
Introduction	1
Population Forecasting Background	1
2008 to 2030 Consensus Forecast	1
Population	4
Employment	8
Income	10
Jurisdictional Splits	12
Natural Resources	15
Land Resources	15
Air Quality	15
Water Supply and Quality	16
Goals and Policies	16
Goal One	16
Goal Two	16
Policies	16
Goal Three	16
Policies	16
Goal Four	16
Policies	16
Conclusion	17
List of Figures	
2030 Jurisdictional Forecast Unincorporated Washoe County	14
List of Tables	
Washoe County Consensus Forecast Summary	2
2. Nevada State Demographer's 2006 Forecast	3
3. Population by Forecast Source	4
4. Washee County Population 2008 2030	5
5. Population and Porcent Composition of Total Population by Generalized Ago Groups	6
6. Consensus Population Foresast by 5 year Age Cehert 2008 2030	6
7. Employment and Percent Composition of Total Establishment Based Employment	
by Industry Group	8
8. Washee County Establishment Based Employment 2008 2030	

#### Washoe County Comprehensive Plan

#### POPULATION ELEMENT

	Pag
9. Washoe County Total Personal Income 2008-2030	1(
10. Washoe County Per Capita Personal Income 2008-2030	
11. 2007 Governor's Certified Population Estimates	1
12. 2007 Jurisdictional Percent of Total Population	1
13. Growth Increment Allocation	- 1
14. 2030 Jurisdictional Distribution of Population (of remaining growth increment)	- 1
15 Year 2030 Total Jurisdiction Forecasts	14

## Acknowledgments

### Washoe County Board of County Commissioners

Robert M. Larkin, Chair Bonnie Weber, Vice Chair Jim Galloway David E. Humke Kitty Jung

### Office of the County Manager

Katy Simon, County Manager John Berkich, Assistant County Manager David Childs, Assistant County Manager

### Washoe County Planning Commission

Christy Magers, Chair Dian VanderWell, Vice Chair Neal Cobb Roger Edwards Roy Hibdon Keith Lockard William Weber

## Washoe County Department of Community Development

Adrian P. Freund, FAICP, Community Development Director

### Project Staff

Donald J. Morehouse, Planner Sara DeLozier, Office Support Specialist Advanced Planning Staff

This page intentionally left blank.

#### Introduction

Nevada Revised Statutes, Section 278.170, requires that counties with populations in excess of 100,000 persons prepare a population element as part of their Comprehensive Plan. The purpose of the Population Element is to provide a method for entities to identify the projected growth in population and to set forth plans, policies and action programs through which the needs of the projected population will be met. The Washoe County Comprehensive Plan Population Element examines the population in terms of past and projected growth, generalized age groups, employment, income and land uses supported by the adopted land use plan through the year 2030-2038.

The impacts associated with projected growth patterns are related to the various subject areas of the Comprehensive Plan. In addition to the Population Element, the Conservation Element addresses issues related to aspects of archaeological and historic significance; scenic resources, land resources such as soils and topography; and water issues such as the availability and use of surface water and groundwater, the treatment of wastewater and urban storm water, flood control, floodplains, wetlands and fisheries; and air quality issues as they relate to strategies for dealing with the increased stationary and mobile emissions which are attributed to new growth. The Land Use and Transportation Element (LUTE) addresses issues related to adequately providing for the land use and transportation systems that will be needed for the projected housing and land use demands, while concurrently discouraging sprawled communities where the automobile is viewed as a necessity to obtain daily amenities. The Public Services and Facilities Element addresses issues relating to the provision of necessary services and infrastructure to support the existing and future population base of unincorporated Washoe County.

#### Population Forecasting Background

The Truckee Meadows Regional Planning Agency (TMRPA) Regional Plan (Regional Plan) sets forth requirements that each of the jurisdictions utilize Consensus Forecasting as the primary technique in developing a population forecast. Washoe County and its regional partners most recently developed the 2008–2018 Consensus Forecast with a 2018-2038 2008 – 2030 forecasted time frame that took into account the variables of population growth rates, age distribution, employment, and income. The previous Consensus Forecast (2003/2016-2025/2036) was developed in 2003/2016.

## 2008 - 2030 Consensus Forecast

The <u>most current Consensus for Washoe County</u>, at the time of this writing is the <u>2008–2018</u> Consensus Forecast for Washoe County <u>which</u> uses a number of leading forecasts, which has several advantages over using a single source for forecasting population. The consensus approach minimizes the risk of large forecast errors and consensus forecasts consistently outperform individual forecasts across a range of variables. <u>Washoe County recognizes the use of the most current adopted version of the Washoe County Consensus Forecast for all master planning and regional planning activities.</u>

The most current Consensus for Washoe County is available at tmrpa.org, and is incorporated herein, by reference.

Five reputable sources of long-term forecasts for Washoe County were used: Global Insight, a national forecasting firm in Massachusetts that prepares national, state and county forecasts; NPA Data Services, Inc., a national forecasting firm in Arlington, VA that forecasts for every county in the United States, as well as state and national forecasts; Truckee Meadows Water Authority's Population and Employment Econometric Model; Woods and Poole, a national forecasting firm in Washington, DC that forecasts for every county in the United States, as well as state and national forecasts; and the 2006 State Demographer's Forecast.

The 2008 Consensus Forecast uses these sources and outlines the projected population, employment and income for Washoe County through the year 2030. The forecasts in this document are for all of Washoe County (Rene MSA) including both the cities of Rene and Sparks and the unincorporated areas of Washoe County, including Incline Village. A summary of the consensus forecast for Washoe County is shown in Table 1.

Table One: Washoe County Consensus Forecast Summary

Table 1
Washoo County Consonsus Forecast Summary

Trachico County Conconcaci Crocaci Cammary							
<del>Yoar</del>	Total Population	Total Establishment Based Employment	Total Personal Income \$ (*000)	Por Capita Income			
2008	410,037	<del>-201,360</del>	\$17,803,307	\$43,041			
<del>2010</del>	437,439	<del>-304,640</del>	\$10,322,433	\$44,832			
<del>2015</del>	483,803	<del>338,685</del>	\$23,673,633	\$49,823			
2020	528,654	<del>373,960</del>	\$28,733,037	<del>\$55,217</del>			
2025	573,332	<del>-410,670</del>	\$34,688,380	<del>\$61,058</del>			
2030	620,323	<del>-449,883</del>	\$42,010,473	<del>\$67,975</del>			

The forecasts prepared by Global Insight, NPA Data Services, Inc., Truckee Meadows Water Authority, Woods and Poole, and the 2006 State Demographer's Forecast were compared for consistency and then averaged to arrive at a consensus number. When comparable numbers were not available from each of the five sources, only the numbers that were comparable were averaged. When less than five sources were used, it is noted in the text.

Table 2: Nevada State Demographer's 2006 Forecast

### The 2006 Nevada State Demographer's

## Forecast of Washoo County Population (2006 2030\*)

Year	Population
<del>2006</del>	<del>406,223</del>
<del>2007</del>	415,775
2008	4 <del>25,55</del> 4
<del>2000</del>	<del>435,535</del>
<del>2010</del>	<del>445,660</del>
<del>2011</del>	4 <del>55,878</del>
<del>2012</del>	466,152
<del>2013</del>	<del>476,300</del>
<del>2014</del>	<del>486,202</del>
<del>2015</del>	496,074
<del>2016</del>	<del>505,614</del>
<del>2017</del>	<del>514,856</del>
<del>2018</del>	<del>523,837</del>
<del>2019</del>	<del>532,567</del>
<del>2020</del>	<del>541,002</del>
2024	<del>549,150</del>
<del>2022</del>	<del>557,050</del>
<del>2023</del>	<del>564,695</del>
<del>202</del> 4	<del>572,112</del>
<del>2025</del>	<del>579,200</del>
<del>2026</del>	<del>586,248</del>
*2027	<del>505,240</del>
* <del>2028</del>	<del>604,250</del>
*2020	<del>613,251</del>
*2030	<del>622,252</del>

Source: Washoe County and Nevada State Demographer.

\*Note The latest version (2007) of the Nevada State Demographer's Foresast is not available at time of printing the 2008 Consensus Foresast. The number of new persons added for each year from 2006 to 2026 was averaged (9,001) and applied to this existing foresast in order to extend the population figures to 2030.

Cooperatively, Washoe County and the Nevada State Demographer prepare annual population estimates for July 1 of each year.

## **Population**

According to the 2008 Consoneus Forecast, total population in Washee County is projected to grow from 410,037 in 2008 to 620,323 in 2030. This represents an average annual growth rate of 1.48 percent. The highest forecasted population for 2030 was 665,150 from NPA Data Services, Inc., and the lowest forecasted population was 539,220 from Woods and Poole. The 2008 and 2030 forecasted population by each source is shown in Table 3.

Table Three: Population by Forecast Source

Table 3
Population by Forecast Source

Forecast Source	2008 Population	2030 Population
Global Insight	414,900	649,710
NPA Data Services, Inc.	<del>417,440</del>	<del>665,150</del>
Truckee Meadows Water Authority (TMWA)	<del>428,780</del>	<del>625,285</del>
Woods and Poolo	<del>408,510</del>	<del>530,220</del>
2006 State Demographer's Forecast	<del>425,554</del>	<del>622,252</del>
Consensus Forecast (Five Sources)	<del>419,037</del>	- <del>620,323</del>

Source: Waches County, Clobal Insight, NPA, Woode and Peele, TMWA, and 2006 State Demographer's Forecast.

Most recent vital statistics from the Center for Health Data and Research Nevada State Health Division data show that the natural increase in population (i.e., births minus deaths) results in a "natural" growth rate of 0.71 percent per year. When compared to the forecast for total population, which is projected to grow at an average annual rate of 1.48 percent, the remaining component of the growth rate that results from other factors (net in-migration) is 0.77 percent.

The consensus population forecast for each year is shown in Table 4.

Table Four: Washee County Population 2008 2030

Table 4
Washoe County Population 2008 – 2030

<del>Yoar</del>	Population Population
2008	419,037
<del>2000</del>	<del>428,105</del>
<del>2010</del>	<del>427,430</del>
<del>2011</del>	446,883
<del>2012</del>	4 <del>56,215</del>
<del>2013</del>	<del>465,550</del>
<del>2014</del>	<del>474,670</del>
<del>2015</del>	483,803
2016	492,789
<del>2017</del>	<del>501,705</del>
<del>2018</del>	<del>510,722</del>
<del>2019</del>	<del>519,742</del>
2020	<del>528,654</del>
<del>2021</del>	<del>527,620</del>
<del>2022</del>	<del>546,515</del>
<del>2023</del>	<del>555,480</del>
2024	564,348
<del>2025</del>	<del>573,332</del>
<del>2026</del>	<del>582,242</del>
<del>2027</del>	<del>591,692</del>
<del>2028</del>	601,181
<del>2020</del>	<del>610,725</del>
<del>2030</del>	620,323

Source: Washoe County, NPA, Global Insight, Woods and Poole, TMWA, and 2006 State Demographer's Forecast.

According to the 2008 Consensus Forecast, the age distribution of the population is expected to shift ever the next two decades. Changes of note include the continued aging of the baby becomer population, a decrease in the working group (ages 20 64) and a marked increase in the retired group (ages 65 and older). Population by schort data is available from Global Insight, NPA Data Services, Inc. and Woods and Poole, however, this data is not available from TMWA or the 2006 State Demographer's Forecast. Population by 5-year Age Cohort for 2008 ~ 2030 is shown in Table 6 on page 7.

Table Five: Population and Percent Composition of Total Population by Generalized Age Groups

Table 5
Population and Percent Composition of Total Population by Generalized Age Groups

Generalized Age Group		<del>2008</del>	<del>2030</del>		
Generalized Age Group	Population	Percent of Total	Population	Percent of Total	
Preschool (Ages 0-4)	20,243	<del>7%</del>	<del>43,483</del>	<del>7%</del>	
School (Ages 5-19)	<del>83,011</del>	<del>20%</del>	<del>123,483</del>	<del>20%</del>	
Werking (Ages 20-64)	251,731	<del>61%</del>	344,293	<del>56%</del>	
Retired (Ages 65 and older)	48,753	<del>12%</del>	<del>106,767</del>	<del>17%</del>	
Totals*	413,638	<del>100%</del>	<del>618,026</del>	<del>100%</del>	

Source: Washoe County, Global Insight, NPA and Woods and Poole.

Note: \*Population by cohort is not available from Truckee Meadows Water Authority or 2006 State

Demographer's Forecast

Table Six: Consensus Population Forecast by 5 year Age Cohort 2008 2030

# Table 6 Consensus Population Forecast by 5 year Age Cohort 2008 2030

Aga	2008	2000	<del>2010</del>	2044	2042	2043	2044	2045	<del>2046</del>	2047	2048
04	29,243	29,940	30,493	31,130	31,783	32,440	33,087	33,743	34,380	35,020	35,637
5-9	27,427	27,950	28,637	29,257	29,893	30,543	31,247	31,817	32,453	33,133	33,807
10-14	27,437	27,760	28,070	28,300	28,787	20,277	20,800	30,307	32,257	31,643	32,300
<del>15 <b>1</b>9</del>	29,047	29,453	29,780	30,213	30,570	30,887	31,280	31,643	31,973	32,643	32,913
20-24	20,347	30,203	31,107	31,023	32,600	33,337	33,777	34,160	34,640	35,057	35,300
25.10	28,673	29,310	30,080	30,620	31,237	31,810	32,500	33,280	33,967	34,653	35,200
30-34	27,580	28,097	28,430	29,050	29,550	30,157	30,780	31,537	32,033	32,637	33,203
35 30	29,060	29,193	29,443	29,760	30,170	30,753	31,227	31,537	32,673	32,673	33,307
40-44	28,977	29,040	29,323	29,637	29,930	30,113	30,227	30,467	30,750	31,140	31,683
4 <del>5 40</del>	31,087	31,340	31,367	31,367	31,423	31,503	31,760	32,240	32,733	33,223	33,607
50-\$4	29,837	30,267	30,773	31,170	31,507	31,793	32,093	32,193	32,250	32,380	32,530
<del>55 do</del>	25,003	26,623	27,150	27,680	28,103	28,640	28,013	20,273	20,557	20,703	20,000
60-64	21,177	22,110	23,047	23,813	24,323	24,830	25,453	25,967	26,463	26,953	27,387
65- <b>6</b> 9	<del>16,137</del>	16,973	<del>17,790</del>	<del>18,643</del>	<del>19,570</del>	20,447	21,203	22,013	22,670	23,087	23,520
70.74	11,883	12,370	12,890	<del>13,440</del>	14,087	14,733	15,047	46,020	16,693	17,363	18,167
75+	20,733	21,627	<del>22,613</del>	23,673	24,817	26,040	27,337	28,863	30,100	31,680	33,290
Total	413,638	422,256	430,993	439,766	448,530	457,303	465,824	475,150	485,592	493,078	501,931

## Table Six: Consensus Population Forecast by 5 year Age Cohort 2008 2030 (continued)

Age	2019	2020	2021	2022	2023	2024	2025	2026	2027	2028	2029	2030
<del>0 4</del>	36,200	36,023	37,557	38,100	38,837	30,483	40,157	40,820	41,400	42,133	42,817	43,483
<del>5 9</del>	34,487	35,157	35,833	36,487	37,140	37,770	38,420	39,053	39,710	40,330	40,950	4 1,583
<del>10-14</del>	33,033	33,613	34,280	34,080	35,700	36,407	37,120	37,820	38,513	30,157	30,703	<del>40,423</del>
15 19	33,410	34,127	34,813	35,523	36,263	37,077	37,727	38,463	39,240	39,990	40,737	41,477
<del>20-24</del>	35,850	36,227	36,593	37,030	<del>37,610</del>	38,140	38,967	39,753	40,580	41,393	42,287	42,970
25 29	35,540	35,777	36,130	36,397	36,580	36,877	37,083	37,277	37,500	38,007	38,467	39,260
<del>30 34</del>	33,927	34,710	35,430	36,127	36,683	36,993	37,230	37,557	37,793	38,073	38,470	38,750
<del>35-30</del>	33,073	34,767	35,320	35,073	36,627	<del>37,430</del>	38,327	30,137	30,023	40,673	41,167	41,603
<del>40-44</del>	32,127	32,377	32,957	33,423	34,027	34,643	35,407	35,917	36,530	37,250	38,123	3 <del>0,090</del>
<del>45-49</del>	33,057	34,413	34,050	35,570	36,357	37,037	37,550	38,380	30,150	30,877	40,637	41,530
50-54	32,860	33,377	33,923	34,443	34,880	35,257	35,770	36,330	37,007	37,650	38,187	38,537
<del>55-59</del>	30,230	30,253	30,263	30,317	30,403	30,643	31,063	31,490	31,903	32,173	32,393	32,723
60 64	27,657	27,993	28,287	28,527	28,737	28,980	29,033	29,067	29,153	29,227	29,447	20,830
65-69	24,083	24,527	24,960	25,397	25,787	26,017	26,317	26,563	26,763	26,937	27,167	27,187
<del>70-74</del>	48,803	40,460	20,013	20,340	20,720	21,187	21,583	21,040	22,327	22,667	22,863	23,137
<del>75+</del>	34,947	36,667	38,447	40,400	42,393	44,353	46,370	48,343	50,270	52,313	54,397	56,443
Total	511,174	520,368	529,756	539,124	548,744	558,294	568,124	577,910	587,852	<del>597,850</del>	607,902	648,026
												lι

Source: Washee County, NPA, Clobal Insight and Weede and Pools

Note: Population by cohort is not available from Truckee Meadows Water Authority or 2006 State
Demographer's Forecast, therefore the total population number is slightly lower than the
Washoe County Consensus Forecast figures.

## Employment |

According to the 2008 Consensus Forecast, employment for all of Washee County is projected to grow from 201,360 in 2008 to 440,883 in 2030. This represents an average annual growth rate of 1.6 percent. The 2008 and 2030 forecasted employment and percent of total employment by industry group is shown below in Table 7. To allow for consistency within employment sectors, only employment data from NPA Data Services and Woods and Poole forecasts was used.

Table Seven: Employment and Percent Composition of Total Establishment Based Employment by Industry Group

Table 7
Employment and Percent Composition of Total
Establishment Based Employment by Industry Group

Employment by Industry		008		2030
Group	<del>Jobs</del>	Percent of Total	<del>Jobs</del>	Percent of Total
Natural Resources	2,833	<del>1%</del>	<del>5,007</del>	1%
Construction	26,458	9%	38,558	9%
Manufacturing	<del>16,656</del>	<del>6%</del>	<del>26,553</del>	<del>6%</del>
Transportation, Communication and Public				
Utilities	<del>15,748</del>	<del>5%</del>	23,204	<del>5%</del>
	14,377	5%	25,568	6%
Retail Trade	37,904	<del>13%</del>	60,567	<del>13%</del>
Finance, Insurance, & Real Estate	30,003	11%	49,586	11%
Services	116,930	40%	179,688	40%
Government	29,391	<del>10%</del>	41,055	9%
<del>Totals</del>	201,360	<del>100%</del>	440,883	<del>100%</del>

Source: Washoe County, NPA and Woods and Poole.

Note: The employment data include wage and salary workers, proprietors, private household employees, and miscellaneous workers of full and part time jobs. Because part time workers are included, a percen helding two part time jobs would be sounted twice. Jobs are counted by place of work and not place of residence of the worker. Therefore, a job in the Reno Metropolitan Area is counted in Washoe County, regardless of where the worker resides. Due to rounding, the "Percent of Total" may not add up to 100%.

Industry sectors remain remarkably stable from 2008 to 2030. An increase is seen in Wholesale Trade, up from 5% to 6%, while the Government sector suffers a slight decline, from 10% to 0%. The industries that represent the largest percentage of total employment in 2030 are Services, Finance, Insurance and Real Estate (FIRE) and Retail Trade. The largest numeric increase is in the Services sector, up 62,758 jobs, followed by Retail Trade, with an increase of 22,633 jobs.

The industries that represent the smallest percentage of total employment in 2030 are Natural Resources, Manufacturing, Wholesale Trade and Transportation, Communication and Public Utilities. The smallest numeric increase is seen in the Natural Resources category (comprised of Mining, Agricultural Services, Other and Farm Based employment sectors) with an increase of just 2,174 jobs. Transportation, Communication and Public Utilities has the second smallest numeric increase over time, at 7,456 jobs.

The consensus employment forecast by year is listed in Table 8.

## Table Eight: Washoe County Establishment Based Employment 2008 2030

Table 8
Washee County Establishment Based Employment 2008 2030

Year	Employment Employment
2008	<del>291,360</del>
<del>2000</del>	<del>208,100</del>
<del>2010</del>	<del>304,640</del>
<del>2011</del>	<del>311,455</del>
2012	318,360
<del>2013</del>	<del>325,030</del>
<del>2014</del>	<del>331,975</del>
2015	338,685
2016	345,695
<del>2017</del>	<del>352,720</del>
<del>2018</del>	<del>350,780</del>
2019	<del>366,860</del>
2020	373,960
<del>2021</del>	381,000
<del>2022</del>	388,580
2023	<del>395,785</del>
2024	403,370
<del>2025</del>	<del>410,670</del>
<del>2026</del>	<del>418,360</del>
2027	426,120
2028	<del>432,960</del>
<del>2029</del>	441,880
2030	449,883

Source: Washoe County, NPA and Woods and Pools,

Note: Total establishment based employment is based on NPA Data Services, Inc. and Woods and Poole fereseate. The Truckee Meadows Water Authority fereseat does not provide data regarding employment.

#### Income

According to the 2008 Consensus Forecast, total personal income is expected to grow from \$17,903,307 in 2008 to \$42,010,473 in 2030. This represents the total personal income received by persons from wages and salaries, other labor income, and transfer payments less personal contributions for social insurance as adjusted for place of residence. All personal income data are presented in 2004 dellars. This is used to measure the "real" change in earnings and income when inflation is taken into account. The consensus ferecast for total personal income for each year is shown in Table 9.

Table Nine: Washoe County Total Personal Income 2008 2030

Table 0
Washee County Total Personal Income 2008 2030

<del>Yoar</del>	Total Personal Income \$ ('000)
<del>2008</del>	<del>17,803,397</del>
<del>2000</del>	<del>18,550,237</del>
<del>2010</del>	<del>10,322,433</del>
<del>2011</del>	<del>20,147,713</del>
<del>2012</del>	<del>21,002,110</del>
<del>2013</del>	<del>21,852,070</del>
<del>2014</del>	<del>22,757,853</del>
<del>2015</del>	<del>23,673,633</del>
<del>2016</del>	24,635,127
<del>2017</del>	<del>25,626,317</del>
<del>2018</del>	<del>26,646,637</del>
<del>2019</del>	<del>27,675,017</del>
<del>2020</del>	<del>28,733,037</del>
<del>2021</del>	<del>20,840,343</del>
<del>2022</del>	<del>20,087,837</del>
<del>2023</del>	<del>32,169,760</del>
<del>202</del> 4	<del>33,402,743</del>
<del>2025</del>	<del>34,688,380</del>
<del>2026</del>	<del>36,023,317</del>
<del>2027</del>	37,477,263
2028	38,948,053
<del>2020</del>	40,472,320
2030	<del>42,010,473</del>

Source: Washoe County NPA, Global Insight and Woods and Poole

Note: Total personal income is based on Global Insight, NPA Data Services, Inc. and Woods and Poole forecasts. The Truckee Meadows Water Authority forecast or 2006 State Demographer's Forecast does not provide data regarding income.

The consensus forecast for per capita personal income for each year is listed below:

Table Ten: Washoo County Per Capita Personal Income 2008-2030

Table 10
Washoe County Per Capita Personal Income 2008 –2030

<del>Yoar</del>	Por Capita Porsonal Income
2008	43,041
<del>2000</del>	<del>43,031</del>
<del>2010</del>	44,832
<del>2011</del>	4 <del>5,815</del>
<del>2012</del>	<del>46,82</del> 4
<del>2013</del>	<del>47,785</del>
<del>2014</del>	48,855
<del>2015</del>	49,823
2016	<del>50,732</del>
<del>2017</del>	<del>51,972</del>
<del>2018</del>	<del>53,088</del>
<del>2019</del>	<del>54,140</del>
2020	<del>55,217</del>
<del>2021</del>	<del>56,328</del>
<del>2022</del>	<del>57,478</del>
<del>2023</del>	<del>58,624</del>
2024	59,830
<del>2025</del>	<del>61,058</del>
<del>2026</del>	<del>62,334</del>
<del>2027</del>	<del>63,753</del>
<del>2028</del>	<del>65,147</del>
<del>2020</del>	<del>66,577</del>
<del>2030</del>	<del>67,975</del>

Source: Washoe County, Global Insight, NPA and Woods and Pools

Note: Total per capita personal income is based on Global Insight, NPA Data Services, Inc. and Woods and Poele feresasts. The Truskee Meadows Water Authority feresast and 2006 State Demographer's Forecast does not provide data regarding income.

### Jurisdictional Splits

Rone, Sparks and Washoo County use the Governor's certified population estimates of 2007 as a starting point for determining jurisdictional forecasts for the year 2000.

Table Eleven: 2007 Governor's Certified Population Estimates

Table 11
2007 Governor's Cortified Population Estimates

Ι.	2001 001011101 0 00111110	a i opulation Ecumatoo
I	Washoe County Total 2007	4 <del>18,061</del>
	Reno City Total 2007	220,613
	Sparks City Total 2007	<del>80,440</del>
	Unincerperated Washee County Total 2007	<del>107,999</del>

In 2007, each jurisdiction contained the following percent of total population:

Table Twelve: 2007 Jurisdictional Percent of Total Population

Table 12
2007 Jurisdictional Percent of Total Population

Rene Percent of Total	<del>52.77%</del>
Sparks Percent of Total	<del>21.40%</del>
Unincorporated Washoe County Percent of Total	<del>25.83%</del>

An analysis of historic census and estimated population figures since 1980 shows these jurisdictional percentages have remained relatively stable over time, with little apparent impact attributable to previous regional plans (prior to the 2007 Truckee Meadows Regional Plan Update) or conforming jurisdiction master plans.

In the 2008 Censensus Foresast, there was a desire to reflect a potential impact of the 2007 Truckee Meadows Regional Plan on jurisdictional shares of population through the year 2030. The influence of plan policies on growth and development patterns, and the possible impacts on future settlement patterns are the subject of significant debate and reflect a different approach to foresasting in a multi-jurisdictional environment than foresasts based on a more reflection and continuation of historic trends. While all forecasts reflect inherent uncertainties, especially in regions with highly variable decadal growth rates, forecasts associated with regional plan policies can provide a useful guide, over time, as to the effectiveness and need for amendment of such growth policies.

The year 2030 Washee County Consensus Forecast of 620,343 persons exceeds the 2007 Governor's certified estimate of 418,061 by a growth increment of 202,262 persons.

Reno, Sparks and Washoe County have decided to allocate the growth increment of 202,262 persons in the following manner:

#### Table Thirteen: Growth Increment Allocation

# Table 13 Growth Increment Allocation

25% of Growth Increment (50,566 persons) at	Allocate to Centers, TOD Corridors, Emerging				
<del>Year 2030</del>	Employment Centers in Rone and Sparks				
75% of Growth Increment (151,696 persons) at	Allocate based on adjusted jurisdictional shares				
<del>Year 2030</del>	of population of 50% City of Reno, 24% City of				
	la'' i				
I .	Sparke and 26% Unincorporated Washoo				

The approach that allocates 25% of the growth increment to Centers, TOD Corridors and Emerging Employment Centers recognizes that the 2007 Regional Plan policies have increasing impact over time. Thus, the growth increment attributed to those policies increases from 2008 to 2030 in a linear fashion. Interpolation of jurisdictional population forecasts from 2008 to 2030 is the responsibility of each jurisdiction and is addressed in local population master plan elements, if desired. This consensus forecast establishes only the beginning (2007 certified estimates) and end points (allocated 2030 consensus forecast by jurisdiction) of that forecast series for each jurisdiction through the year 2030.

Analysis of the 25% population increment (50,566 persons) allocated to each jurisdiction's Centers, TOD Corridors and Emerging Employment Centers (EEC's) yielded the following assumptions based on corridor, center and emerging employment center land areas and density assumptions:

- 21.3% of the increment will be allocated to the City of Rone (43.082 persons);
- 3.7% of the increment will be allocated to the City of Sparks (7,484 persons).

While the City of Sparks has major emerging employment centers in its jurisdiction, it is recognized that these EEC's have lower densities than centers and corridors and that these EEC's are located in or near to Sparks' traditional growth areas. Sparks' EEC's, however, are extremely important to jobs housing balance and trip roduction policies.

In the future, Washee County is expected to designate at least two Secondary Transit Corridors and to designate Infill Opportunity Areas under the policies of the 2007 Regional Plan. Under the forecast approach of the Consensus Forecast, Washee County may analyze the impact of these designations and include any appropriate and related population shares in its Population Element to be submitted to the Regional Planning Agency. Washee County may also consider in the future approved but not built development as a component of its Population Element.

Allocation of the remaining (non-centers, corridors and EEC) growth increment (75% or 151,596 persons) to the jurisdictions is based upon a minor modification of the historic jurisdictional distribution of population, as follows:

Table Fourteen: 2030 Jurisdictional Distribution of Population (of remaining growth increment)

Table 14
2030 Jurisdictional Distribution of Population (of remaining growth increment)

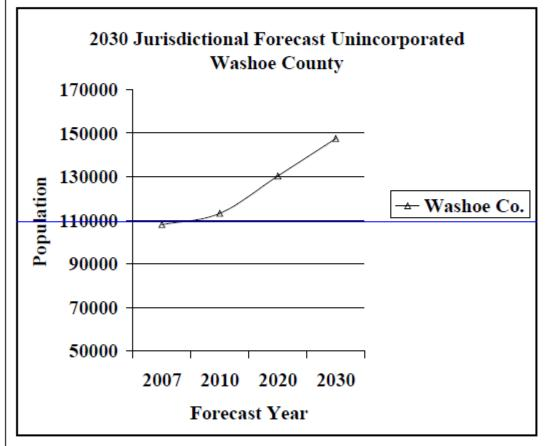
City of Rone Year 2030 Allocation	<del>50%</del>	75,848 persons
City of Sparks Year 2030 Allocation	24%	36,407 persons
Unincorporated Washoe County Year 2030 Allocation	<del>26%</del>	39,441 persons

### Table Fifteen: Year 2030 Total Jurisdiction Forecasts

Table 15

Jurisdiction	on 2007 Certified Centers, C		Remaining	2030 Jurisdiction
	Estimates	and EEC Increment	Increment	Forecast
Reno	<del>220,613</del>	4 <del>3,082</del>	<del>75,848</del>	<del>339,543</del>
<del>Sparks</del>	<del>80,440</del>	<del>7,484</del>	<del>36,407</del>	<del>133,340</del>
Unincorporated	<del>107,000</del>		<del>30,441</del>	<del>147,440</del>
Washee County				
Total County	418,061	<del>50,566</del>	<del>151,696</del>	620,323

Figure 1: 2030 Jurisdictional Forecast Unincorporated Washee County



This page left intentionally blank.

# **Washoe County Master Plan List of Scheduled Additions**

	Addition list of items to be addressed	Master Plan Element	Regional Plan Policies to be Addressed	TMRPA's Initial Thoughts on Timeframe	Assigned Planner
1.	Include language recognizing the use of the most current adopted Washoe County Consensus Forecast	POPULATION	PG 3	Short term	Roger
2.	Include language addressing the use of the Regional Strategy for Housing Affordability	HOUSING	PG 4	Short term	<u>Eric</u>
3.	Include language identifying how Washoe County will be limiting development outside the TMSA to 2% of the cumulative development		RF 1	Long term	
4.	Include language acknowledging the Regional Land Designations and the Priority Hierarchy for Development	LUTE	RF 2	Short term	Chris/Dan
5.	Include language referencing the Regional Land Designations Density Requirements		RF 3	Long term	
6.	Include language describing the limitation of development outside of the TMSA to not allow new divisions of land that would create a parcel less than five acres in size	LUTE	RF 6	Short term	Chris/Dan
7.	Address Rural Development Area (RDA) Establishment and Requirements		RF 7	Long term	
8.	Address Freestanding Communities Requirements		RF 9	Long term	

# **Washoe County Master Plan List of Scheduled Additions**

9.	Include language referencing the List of Facilities and Services Standards	PS&F	PF 1	Short term	Julee/Trevor
10.	Include language recognizing the promotion of facilities and services in line with the priority hierarchy for development	PS&F	PF 2	Short term	Julee/Trevor
11.	Identify that water and wastewater infrastructure will not be extended from the TMSA to the RA, except for the management of reclaimed water as a method to effectively manage reclaimed water from wastewater treatment facilities	PS&F	PF 4	Short term	Julee/Trevor
12.	Include language acknowledging use of the Regional Water Management Plan	PS&F	PF 7, NR 12	Short term	Julee/Trevor
13.	Include language identifying that the location of new schools of at least 300 full-time students is not allowed in the Rural Area		PF 9	Long term	
14	Address Regional Plan requirements for Regional Utility Corridor and Sites	PS&F	PF 12 - 16	Short term: Include one line indicating Regional Plan Polices are followed Long Term: Address the specific requirements	Julee/Trevor
15.	Demonstrate a commitment to the development of regional renewable energy generation		PF 18	Long term	
16.	Include strategies that reduce urban heat island impacts		NR 10	Long term	